

Approved By

JOB NO.: TCS01216/21

WSD Contract No.: 3/WSD/20 -

Reclaimed Water Supply to Sheung Shui and Fanling

MONTHLY ENVIRONMENTAL MONITORING & AUDIT REPORT (No.30) – MAY 2024

PREPARED FOR

WATER SUPPLIES DEPARTMENT

Reference No.

Quality Index

Date

12 June 2024	TCS01216/21/600/R0105v1	Ath	The
			TW Tam
		Martin Li	Environmental Team
		Environmental Consultant	Leader

Prepared By

Version	Date	Description
1	12 June 2024	First Submission



NATURE & TECHNOLOGIES (HK) LIMITED

科 技 環 保(香 港)有 限 公 司

Unit 2410, 24/F., Fortis Tower, 77-79 Gloucester Road, Wanchai, Hong Kong 香港灣仔告士打道 77-79 號富通大廈 24 樓 10 室

Tel 電話: (852) 2877 3122 Fax 傳真: (852) 2511 0922 Email 電郵: enquiry@nt.com.hk Website 網址: http://www.nt.com.hk

Date: 13th June 2024

Project Manager
Water Supplies Department
Immigration Tower, 7 Gloucester Road,
Wan Chai, Hong Kong
Attn: Mr. Tim Wong

Dear Sir,

Agreement No. CE67/2017(WS)

Reclaimed Water Supply to Sheung Shi and Fanling – Investigation, Design and Construction Independent Environmental Checker (IEC) Services for Shek Wu Hui Water Reclamation Plant under Contract No. 3/WSD/20

Monthly EM&A Monitoring Report for May 2024

We refer to the monthly EM&A Report for May 2024 for WSD Contract No.: 3/WSD/20 – Reclaimed Water Supply to Sheung Shui and Fanling certified by the Environmental Team Leader on 12th June 2024. Please note we have no adverse comments on the captioned submission. The captioned submission is hereby verified in accordance with the requirement stipulated in Condition 3.4 of Environmental Permit No. FEP-01/470/2013.

Should you have any query, please feel free to contact the undersigned at 8493 5543.

Yours Sincerely,

Vega Wong

Independent Environmental Checker

c.c.

- ET Leader AUES (Attn: Mr. T.W. Tam) [by Email: twtam@fordbusiness.com]
- Resident Engineer Binnies Hong Kong Limited (Attn: Mr. Chester Chan) [by Email: chancw@binnies.com]



EXECUTIVE SUMMARY

- ES.01 Water Supplies Department (WSD) is the Project Proponent and the Permit Holder of **Reclaimed**Water Supply to Sheung Shui and Fanling (hereinafter referred as "the Contract Works"), which
 is a Designated Project to be implemented under Further Environmental Permit number
 FEP-01/470/2013 (hereinafter referred as "the FEP-01/470/2013" or "the FEP").
- ES.02 In according with the Updated EM&A Manual stipulation and the location of Contract Works, only construction noise monitoring and waterbird of ecological monitoring are required during the construction phase of the Contract Works.
- ES.03 As part of the EM&A programme, Baseline Monitoring Report which determined Action and Limit Levels (A/L Levels) based on the baseline data, has been verified by Independent Environmental Checker (IEC) and submitted to EPD endorsement on 24 November 2021. Also, construction activities under the Contract Works were commenced on 7 December 2021.
- ES.04 This is the 30th monthly EM&A report presenting the monitoring results and inspection findings for the reporting period from 1 to 31 May 2024 (hereinafter 'the Reporting Period').

ENVIRONMENTAL MONITORING AND AUDIT ACTIVITIES

ES.06 Environmental monitoring activities under the EM&A programme in the Reporting Period are summarized in the following table.

Table ES-1 Environmental monitoring activities in the Reporting Period

Environmental Aspect	Environmental Monitoring Parameters / Inspection	Total Occasions during Reporting Period	
Construction Noise	L _{eq(30min)} Daytime	5	
Ecology	Waterbirds	5	
Site Inspection / Audit	ET, the Contractor and RE joint site Environmental Inspection	5	

BREACH OF ACTION AND LIMIT (A/L) LEVELS

ES.07 In the Reporting Period, no construction noise limit level exceedance construction noise was recorded and no noise complaint (i.e. Action Level) was received. No action and limit level exceedance for waterbirds survey was recorded in the Reporting Period. No Notifications of Exceedances (NOEs) was issued to the Resident Engineer (RE), IEC and the Main Contractor. The statistics of environmental exceedance, NOE issued and investigation of exceedance are summarized in the following table.

Table ES-2 Breach of Action and Limit (A/L) Levels in the Reporting Period

Envisonmental	Monitoring	Action Limit Level Level	I imit	Event & Action		
Environmental Aspect	Monitoring Parameters		Level	NOE Issued	Investigation	Corrective Actions
Construction Noise	L _{eq(30min)} Daytime	0	0	0	0	0
Ecology	Waterbirds Abundance	0	0	0	0	0

ENVIRONMENTAL COMPLAINT

ES.08 No environmental complaint was recorded or received in this Reporting Month. The statistics of environmental complaint are summarized in the following table.

Table ES-3 Environmental Complaint Summaries in the Reporting Month

Domontina Domina	Envir	onmental Complaint Statistics		
Reporting Period	Frequency	Cumulative	Complaint Nature	
1 – 31 May 2024	0	0	NA	



ES.09 In addition, no complaint received and emergency events relating to violation of environmental legislation for illegal dumping and landfilling were received.

NOTIFICATION OF SUMMONS AND SUCCESSFUL PROSECUTIONS

ES.10 No environmental summons or successful prosecution was recorded in this Reporting Month. The statistics of summons or successful prosecutions are summarized in the following tables.

Table ES-4 Environmental Summons Summaries in the Reporting Month

Donouting Dowind	Envir	ronmental Summons Statistics		
Reporting Period	Frequency	Cumulative	Complaint Nature	
1 – 31 May 2024	0	0	NA	

Table ES-5 Environmental Prosecution Summaries in the Reporting Month

Donauting Davied	Enviro	onmental Prosecution Statistics		
Reporting Period	Frequency	Cumulative	Complaint Nature	
1 – 31 May 2024	0	0	NA	

REPORTING CHANGE

ES.11 No report change in the reporting period.

SITE INSPECTION

- ES.12 Weekly site inspections to evaluate the site environmental performance have been carried out by the RE, ET and the Main Contractor on 2, 10, 16, 23 and 30 May 2024. No non-compliance was noted during the site inspection.
- ES.13 IEC inspection was conducted on 10 May 2024.

FUTURE KEY ISSUES

- ES.14 E&M work at ReWPS & HCF, and fence wall construction work at SWHWRP will be the major construction work in the coming month. The Contractor should pay attention to potential water quality impact from fence wall construction work and waste impact from E&M Work, and implement mitigation measures according to the ISEMM.
- ES.15 As the wet season has approached, the Contractor was general reminded to paid attention to water quality mitigation measures such as ensure sufficient wastewater treatment facilities capacity is provided on site and keep review on the temporary drainage system to avoid water quality impact arise from the Project.
- ES.16 Details of the future issues in the coming month are described in Section 9.4.



TABLE OF CONTENTS

1.	INTE	RODUCTION	1
	1.1	BACKGROUND	1
	1.2	REPORT STRUCTURE	2
2.	PRO	JECT ORGANIZATION AND CONSTRUCTION PROGRESS	3
	2.1	PROJECT ORGANIZATION	3
	2.2	CONSTRUCTION PROGRESS	4
	2.3	SUMMARY OF ENVIRONMENTAL SUBMISSIONS	4
3.	SUM	IMARY OF IMPACT MONITORING REQUIREMENTS	6
	3.1	GENERAL	6
	3.2	REQUIREMENT OF CONSTRUCTION NOISE MONITORING	6
		LOCATION OF CONSTRUCTION NOISE IMPACT MONITORING	6
	3.4	ACTION AND LIMIT LEVEL FOR CONSTRUCTION NOISE	6
	3.5	NOISE MONITORING METHODOLOGY	7
		MONITORING PROCEDURE	7
	3.7	DATA MANAGEMENT AND DATA QA/QC CONTROL	7
		REQUIREMENT OF WATERBIRDS ECOLOGICAL IMPACT MONITORING	8
	3.9	MONITORING METHODOLOGY FOR WATERBIRDS ECOLOGICAL IMPACT MONITORING	
	3.10	EVENT ACTION PLAN	9
4.		ISTRUCTION NOISE MONITORING	11
	4.1	GENERAL	11
	4.2	RESULTS OF NOISE MONITORING	11
5.		LOGY WATERBIRD MONITORING	12
	5.1	GENERAL	12
	5.2	RESULTS OF WATERBIRDS SURVEY	12
6.	WAS	STE MANAGEMENT	14
	6.1	GENERAL WASTE MANAGEMENT	14
	6.2	RECORDS OF WASTE QUANTITIES	14
7.	SITE	EINSPECTION	15
	7.1	REQUIREMENTS	15
	7.2	FINDINGS / DEFICIENCIES DURING THE REPORTING MONTH	15
8.	ENV	TRONMENTAL COMPLAINT AND NON-COMPLIANCE	16
	8.1	ENVIRONMENTAL COMPLAINT, SUMMONS AND PROSECUTION	16
9.	IMP	LEMENTATION STATUS OF MITIGATION MEASURES	17
	9.1	GENERAL REQUIREMENTS	17
	9.2	IMPLEMENTATION STATUS OF THE MITIGATION MEASURES IN THE REPORTING PERIOD	OD
		17	
	9.3	TENTATIVE CONSTRUCTION ACTIVITIES IN THE COMING MONTH	17
	9.4	KEY ISSUES FOR THE COMING MONTH	18
10.	CON	ICLUSIONS AND RECOMMENDATIONS	19
	10.1	Conclusions	19
	10.2	RECOMMENDATIONS	19



LIST OF TABLES

TABLE 2-3-1	STATUS OF ENVIRONMENTAL LICENSES AND PERMITS
TABLE 3-4-1	ACTION AND LIMIT LEVELS FOR CONSTRUCTION NOISE
TABLE 3-5-1	EQUIPMENT OF NOISE IMPACT MONITORING
TABLE 3-8-1	Monitoring of Measures to Minimize Disturbance to Waterbirds on the NG Tung, Sheung Yue and Shek Sheung Rivers
TABLE 3-9-1	ECOLOGICAL MONITORING STATIONS
TABLE 3-10-1	EVENT AND ACTION PLAN FOR CONSTRUCTION NOISE MONITORING
TABLE 3-10-2	EVENT AND ACTION PLAN OF ECOLOGICAL (WATERBIRDS) MONITORING
TABLE 4-2-1	SUMMARIES OF NOISE MONITORING RESULTS OF CP-KTN-NMS5
TABLE 5-1-1	REPRESENTATIVE WATERBIRDS
TABLE 5-2-1	TOTAL BIRD SPECIES AND ABUNDANCE AT POINT COUNT LOCATIONS IN THE REPORTING MONTH
TABLE 5-2-2	ABUNDANCE OF REPRESENTATIVE WATERBIRDS AT POINT COUNT LOCATIONS IN THE REPORTING MONTH
TABLE 6-2-1	SUMMARY OF QUANTITIES OF INERT C&D MATERIALS
TABLE 6-2-2	SUMMARY OF QUANTITIES OF C&D WASTES
TABLE 7-2-1	SITE OBSERVATIONS
TABLE 8-1-1	STATISTICAL SUMMARY OF ENVIRONMENTAL COMPLAINTS
TABLE 8-1-2	STATISTICAL SUMMARY OF ENVIRONMENTAL SUMMONS
TABLE 8-1-3	STATISTICAL SUMMARY OF ENVIRONMENTAL PROSECUTION
TARLE 9-1-1	ENVIRONMENTAL MITIGATION MEASURES IMPLEMENTED IN THE REPORTING PERIOD

LIST OF APPENDICES

APPENDIX A	LOCATION OF SHEK WU HUI WATER RECLAMATION PLANT
APPENDIX B	PROJECT ORGANIZATION
APPENDIX C	MASTER CONSTRUCTION PROGRAM AND SITE OVERVIEW PHOTO IN THE REPORTING PERIOD
APPENDIX D	DESIGNATED NOISE MONITORING STATION LOCATION
APPENDIX E	VALID CALIBRATION CERTIFICATES OF MONITORING EQUIPMENT
APPENDIX F	MONITORING SCHEDULE OF THE REPORTING MONTH AND COMING MONTH
APPENDIX G	DATABASE OF MONITORING RESULT
APPENDIX H	GRAPHICAL PLOTS FOR MONITORING RESULT
APPENDIX I	MONTHLY SUMMARY WASTE FLOW TABLE
APPENDIX J	IMPLEMENTATION SCHEDULE FOR ENVIRONMENTAL MITIGATION MEASURES (ISEMM)
APPENDIX K	AS-BUILT DRAWING OF SITE TEMPORARY DRAINAGE
APPENDIX L	WATERBIRDS SURVEY REPORT FOR THE REPORTING MONTH



1. INTRODUCTION

1.1 BACKGROUND

- 1.1.1 Water Supplies Department (WSD) is the Project Proponent of Utilization of Treated Sewage Effluent (TSE) from Shek Wu Hui Sewage Treatment Works. On 30th July 2021, China Geo-Engineering Corporation (hereinafter named as "the Main-Contractor") was awarded WSD Contract Works 3/WSD/20 Reclaimed Water Supply to Sheung Shui and Fanling (hereinafter referred as "the Contract Works").
- 1.1.2 The reclaimed water supply to Sheung Shui and Fanling (SSF) comprises a Shek Wu Hui Water Reclamation Plant (SWHWRP), part of pumping water mains to Table Hill Reclaimed Water Service Reservoir (TBHRWSR), and Kwu Tung North (KTN) New Development Area (NDA) and distribution water mains to SSF area.
- 1.1.3 The SWHWRP, which comprises Hypo-Chlorination Facilities (HCF) and Reclaimed Water Pumping Station (ReWPS), will be located at a long-stripped area between Ng Tung River and Sheung Shui Slaughter House at the northwest of the Shek Wu Hui Sewage Treatment Works (SWHSTW).
- 1.1.4 The HCF, which consists of a hypo-chlorination dosing plant, a chlorine contact tank, dye dosing system, water refilling station, other post-treatment facilitates and storage areas for chemicals, would produce reclaimed water by further treatment of the treated sewage effluent (TSE) pumped from the discharge outlet of the SWHSTW. The treatment capacity of the SWHWRP will be 73,000m3/day.
- 1.1.5 The Reclaimed Water P/S, which will be located at the northwest of the HCF, will receive reclaimed water by gravity from the HCF and deliver to the TBHRWSR serving SSF areas, Kwu Tung North Flushing Water Service Reservoir (KTN FLWSR) serving KTN NDA and Fanling North Flushing Water Service Reservoir (FLN FLWSR) serving Fanling North (FLN) NDA
- 1.1.6 This Work Contract mainly comprise construction of Shek Wu Hui Water Reclamation Plant and laying of the associated water main to produce reclaimed water for supply to the Northeast New Territories areas for non-potable used. It is estimated that about 22 million cubic metres of fresh water can be saved each year ultimately.
- 1.1.7 The construction of Shek Wu Hui Water Reclamation Plant under the Work Contract is a Designated Project to be implemented under Further Environmental Permit number FEP-01/470/2013 (hereinafter referred as "the FEP-01/470/2013" or "the FEP"). Location of Shek Wu Hui Water Reclamation Plant is shown in *Appendix A*.
- 1.1.8 The major work of the Work Contract under FEP included:
 - Civil engineering construction works, including structures, foundations and earthworks for the SWHWRP and ancillary buildings;
 - Electrical and mechanical (E&M), building services, fire services installations, and treatment process system engineering work;
 - Other associated systems and facilities for the SWHWRP.
- 1.1.9 Pursuant to the FEP stipulation, the Main Contractor has commissioned Action-United Environmental Services & Consulting (hereinafter referred as "AUES") as Environmental Team (hereinafter referred as "ET") perform relevant EM&A programme and as well as the associated duties.
- 1.1.10 As part of the EM&A programme, Baseline Monitoring Report which determined Action and Limit Levels (A/L Levels) based on the baseline data, has been verified by Independent Environmental Checker (IEC) and submitted to EPD endorsement on 24 December 2021. Also, construction activities of the Contract were commencement on 7 December 2021.



1.1.11 This is **30**th monthly EM&A report to presenting the monitoring results and inspection findings from *1* to *31 May 2024* of the Reporting Period.

1.2 REPORT STRUCTURE

1.2.1 The report was structured into the following sections:-

1	\mathcal{E}
Section 1	Introduction
Section 2	Project Organization and Construction Progress
Section 3	Summary of Impact Monitoring Requirements
Section 4	Construction Noise Monitoring
Section 5	Ecology Waterbirds Monitoring
Section 6	Waste Management
Section 7	Site Inspections
Section 8	Environmental Complaints and Non-Compliance
Section 9	Implementation Status of Mitigation Measures
Section 10	Conclusions and Recommendations



2. PROJECT ORGANIZATION AND CONSTRUCTION PROGRESS

2.1 PROJECT ORGANIZATION

2.1.1 The project organization is shown in *Appendix B*. The roles and responsibilities of the various parties involved in the EM&A process and the organizational structure of the organizations responsible for implementing the EM&A programme are outlined below.

Water Supplies Department (WSD)

2.1.2 WSD is the Project Proponent and the Permit Holder of the EP of the development of the Project and will assume overall responsibility for the project. An Independent Environmental Checker (IEC) shall be employed by WSD to audit the results of the EM&A works carried out by the ET.

Environmental Protection Department (EPD)

2.1.3 EPD is the statutory enforcement body for environmental protection matters in Hong Kong.

Engineer or Engineers Representative (ER)

- 2.1.4 The ER is responsible for overseeing the construction works and for ensuring that the works are undertaken by the Contractor in accordance with the specification and contract requirements. The duties and responsibilities of the ER with respect to EM&A are:
 - Supervise the Contractor's activities and ensure that the requirements in the Contract Works Specific EM&A Manual are fully complied with;
 - Inform the Contractor when action is required to reduce impacts in accordance with the Even and Action Plans;
 - Employ an IEC to audit the results of the EM&A works carried out by the ET; and
 - Comply with the agreed Event Contingency Plan in the event of any exceedance.

The Main Contractor

- 2.1.5 The Main Contractor is responsible perform construction works and for ensuring that the works are undertaken compliance with the specification and contract requirements. The duties and responsibilities of the Main Contractor with respect to EM&A are:
 - Employ an Environmental Team (ET) to undertake monitoring, laboratory analysis and reporting of environmental monitoring and audit;
 - Provide assistance to ET in carrying out monitoring and auditing;
 - Submit proposals on mitigation measures in case of exceedances of Action and Limit levels in accordance with the Event and Action Plans;
 - Implement measures to reduce impact where Action and Limit levels are exceeded; and
 - Adhere to the agreed procedures for carrying out compliant investigation.

Environmental Team (ET)

- 2.1.6 The ET is responsible perform implementation EM&A programmes of the Contract Works as stipulated in the Updated EM&A Manual ensure the works are fully compliance with environmental regulations. The duties and responsibilities of the ET with respect to EM&A are:
 - Set up all the required environmental monitoring stations;
 - Monitor various environmental parameters as required in the EM&A Manual;
 - Analyze the EM&A data and review the success of EM&A programme to cost effectively
 confirm the adequacy of mitigation measures implemented and the validity of the EIA
 predictions and to identify any adverse environmental impacts arising;
 - Carry out site inspection to investigate and audit the Contractors' site practice, equipment and work methodologies with respect to pollution control and environmental mitigation, and take proactive actions to pre-empt problems;
 - Audit and prepare audit reports on the environmental monitoring data and site environmental conditions;
 - Report on the EM&A results to the IEC, Contractor, the ER and EPD or its delegated representative;
 - Recommend suitable mitigation measures to the Contractor in the case of exceedance of



Action and Limit levels in accordance with the Event and Action Plans;

- Undertake regular and ad-hoc on-site audits / inspections and report to the Contractor and the ER of any potential non-compliance; and
- Follow up and close out non-compliance actions.

Independent Environmental Checker (IEC)

- 2.1.7 The duties and responsibilities of IEC with respect to EM&A are:
 - Review the EM&A works performed by the ET (at not less than monthly intervals);
 - Audit the monitoring activities and results (at not less than monthly intervals);
 - Report the audit results to the ER and EPD in parallel;
 - Review the EM&A reports (monthly summary reports) submitted by the ET;
 - Review the proposal on mitigation measures submitted by the Contractor in accordance with the Event and Action Plans;
 - Check the mitigation measures submitted by the Contractor in accordance with the Event and Action Plans;
 - Check the mitigation measures that have been recommended in the EIA and this Manual, and ensure they are properly implemented in a timely manner, when necessary;
 - Report the findings of site inspections and other environmental performance reviews to ER and EPD;
 - Coordinate the monitoring and auditing works for all the on-going contracts in the area in order to identify possible sources / causes of exceedances and recommend suitable remedial actions where appropriate; and
 - Coordinate the assessment and response to complaints / enquires from locals, green groups, district councils or the public at large.

2.2 CONSTRUCTION PROGRESS

- 2.2.1 In the Reporting Period, the major construction activities of the Contract Works under FEP are listed in below. Moreover, the master construction program and site overview photo in the reporting period are enclosed in *Appendix C*.
 - ReWPS (Pump Hall & Pump sump) installation of solar panel, external wall AGT along riverside, pipe laying along riverside
 - Construction of roof footpath
 - External Works at Site-wide Area Pipe laying in water meter room, installation of Temporary Main Gate

2.3 SUMMARY OF ENVIRONMENTAL SUBMISSIONS

- 2.3.1 To according with the FEP stipulation, the required documents has submitted to EPD for retention as listed below:
 - Project Location Plans;
 - Updated Environmental Monitoring and Audit Manual of Project Specific (TCS01176/21/600/R0012v2); and
 - Baseline Monitoring Report (TCS01216/21/600/R0017v3) for the Project.
- 2.3.2 Summary of the relevant permits, licenses, and/or notifications on environmental protection for the Project is presented in *Table 2-3-1*.

Table 2-3-1 Status of Environmental Licenses and Permits

		Licence/Permit Status			
Item	Description	Ref. no.	Effective Date	Expiry Date	
1	Air Pollution Control	Notification was made	3 Aug 2021	Till the	
	(Construction Dust) Regulation	on 3 Aug 2021		Contract ends	
2	Waste Disposal Regulation –	Account No.: 7041397	8 Aug 2021	Till the	
	Billing Account for Disposal of			Contract ends	
	Construction Waste				
3	Chemical Waste Producer	Application was made	3 Aug 2021	Till the	
	Registration	on 3 Aug 2021		Contract ends	

WSD Contract No.: 3/WSD/20 Reclaimed Water Supply to Sheung Shui and Fanling Monthly Environmental Monitoring & Audit Report (No.30)– May 2024



		Licence/	}	
Item	Description	Ref. no.	Effective Date	Expiry Date
4	Water Pollution Control	Discharge Licence No.:	17 Nov 2021	30 Nov 2026
	Ordinance – Discharge Licence	WT00039707-2021		
5	Construction Noise Permit	CNP No. GW-RN0265-24	27 Mar 2024	26 Aug 2024



3. SUMMARY OF IMPACT MONITORING REQUIREMENTS

3.1 GENERAL

3.1.1 According to the Updated EM&A Manual and the location of the Contract Works, only construction noise monitoring and waterbirds ecological of environmental monitoring are related the Contract Works during the construction phase. Details requirement of noise and waterbirds ecological impact monitoring are presented sub-sections as below.

3.2 REQUIREMENT OF CONSTRUCTION NOISE MONITORING

- 3.2.1 One set of $L_{eq(30min)}$ as 6 consecutive $L_{eq(5min)}$ between 0700-1900 hours on normal weekdays and once every week during course of works. If construction work necessary to carry out at other time periods, i.e. restricted time period (19:00 to 07:00 the next morning and whole day on public holidays) (hereinafter referred as "the restricted hours"), $L_{eq(5min)}$ measurement will be carried out in accordance with the CNP requirements. Supplementary information for data auditing, statistical results such as L_{10} and L_{90} shall also be obtained for reference.
- 3.2.2 Noise measurements shall not be made in fog, rain, wind with a steady speed exceeding 5m/s or wind with gusts exceeding 10m/s. The wind speed shall be checked with a portable wind speed meter capable of measuring the wind speed in m/s.

3.3 LOCATION OF CONSTRUCTION NOISE IMPACT MONITORING

- 3.3.1 According to the Updated EM&A Manual of CEDD Contract No. NDO 14/2018 Advance and First Stage Works of Kwu Tung North and Fanling North New Development Areas, four noise sensitive receivers are designated on Fanling North New Development Areas for construction noise monitoring.
- 3.3.2 According to the geographic location of proposed Shek Wu Hui Water Reclamation Plant and all the recommended designated construction noise monitoring stations, only the designated noise monitoring station CP-KTN-NMS5 (prior named "CP-NMS7") shown in *Appendix D*, is located near the proposed Shek Wu Hui Water Reclamation Plant within 300m (distance about 110m). Therefore, the designated noise monitoring station CP-KTN-NMS5 is recommended for the Contract Works to undertake construction noise monitoring. If the recommended noise monitoring location CP-KTN-NMS5 not available, the ET shall propose alternative monitoring locations/additional monitoring locations and seek approval from the Supervisor of the proposal. When alternative/new monitoring location is proposed, the monitoring location shall be chosen based on the following criteria:
 - (i) at locations close to the major site activities which are likely to have noise impacts;
 - (ii) close to the noise sensitive receivers; and
 - (iii) for monitoring locations located in the vicinity of the sensitive receivers, care shall be taken to cause minimal disturbance to the occupants during monitoring.
- 3.3.3 The construction noise monitoring station shall normally be at a point 1 m from the exterior of the sensitive receivers building façade and be a position 1.2m above the ground. If there is problem with access to the normal monitoring position, an alternative position may be chosen, and a correction to the measurements shall be made to the free field measurements. The ET shall agree with the Supervisor on the monitoring station that is chosen for impact monitoring.

3.4 ACTION AND LIMIT LEVEL FOR CONSTRUCTION NOISE

3.4.1 The Action and Limit levels for construction noise are defined in *Table 3-4-1*. Should non-compliance of the criteria occur, action in accordance with the Action Plan which shown in Section 4 of this report, shall be carried out.



Table 3-4-1 Action and Limit Levels for Construction Noise

Manitaning Lagation	Action Level	Limit Level in dB(A)
Monitoring Location	Time Period: 0700-1900 ho	ours on normal weekdays
CP-KTN-NMS5	When one or more documented complaints are received	75 dB(A) ^{Note 1}

Note 1: If works are to be carried out during restricted hours, the conditions stipulated in the construction noise permit issued by the NCA have to be followed.

3.5 Noise monitoring methodology

Monitoring Equipment

3.5.1 Sound level meter in compliance with the International Electrotechnical Commission Publications 651: 1979 (Type 1) and 804: 1985 (Type 1) specifications was used for carrying out the noise monitoring. Noise equipment used for impact monitoring is listed in *Table 3-5-1*.

Table 3-5-1 Equipment of Noise Impact Monitoring

Equipment	Model
Integrating Sound Level Meter	Rion NL – 52
Calibrator	Rion NC – 75

Remark: Sound level meter IEC 60651:1979 (Type 1) was replaced by 60672 (Type 1) in 2002 (Ref: https://webstore.iec.ch/publication/17086

3.5.2 The sound level meter and calibrator are calibrated and certified by a laboratory accredited under HOKLAS or any other international accreditation scheme at yearly basis. The valid calibration certificates of the monitoring equipment are shown in *Appendix E*.

3.6 MONITORING PROCEDURE

- 3.6.1 All noise measurements were performed with the meter set to FAST response and on the A-weighted equivalent continuous sound pressure level (Leq). Leq_(30min) in six consecutive Leq_(5min) measurements was used as the monitoring parameter for the time period between 07:00-19:00 hours during the baseline monitoring.
- 3.6.2 In general, the sound level meter would be mounted on a tripod at a height of 1.2 m and placed at the assessment point and oriented such that the microphone was pointed to the site with the microphone facing perpendicular to the line of sight. The windshield would be fitted for all measurement. Where a measurement was to be carried out at a building, the assessment point would normally be at a position 1 m from the exterior of the building façade. Where a measurement was to be made for noise being received at a place other than a building, the assessment point would be at a position 1.2 m above the ground in a free-field situation, i.e. at least 3.5 m away from reflective surfaces such as adjacent buildings or walls.
- 3.6.3 Immediately prior to and following each noise measurement the accuracy of the sound level meter was checked using an acoustic calibrator generating a known sound pressure level at a known frequency. Measurements would be accepted as valid only if the calibration level from before and after the noise measurement agrees to within 1.0 dB.
- 3.6.4 Noise measurements would not be made in fog, rain, wind with a steady speed exceeding 5m/s or wind with gusts exceeding 10m/s. The wind speed would be checked with a portable wind speed meter capable of measuring the wind speed in m/s.

3.7 DATA MANAGEMENT AND DATA QA/QC CONTROL

3.7.1 The monitoring data recorded in the equipment would be downloaded directly from the equipment at each monitoring day. The downloaded monitoring data would input into a computerized database properly maintained and handled by the ET's in-house data recording and management system.



3.8 REQUIREMENT OF WATERBIRDS ECOLOGICAL IMPACT MONITORING

- 3.8.1 Where development under the NDAs project is undertaken within 200m (the maximum distance at which it is predicted there may be some disturbance, and hence a reduction in numbers, of large waterbirds) of the Ng Tung, Sheung Yue and Shek Sheung Rivers and Long Valley the monitoring protocol detailed in the updated EM&A Manual Table 12.1 should be followed. A transect should be undertaken throughout the sections of the rivers where NDA construction activities are proposed; as the sensitive receivers (large waterbirds) are easily visible, the transect route needs only follow one bank of the rivers. The transect route should remain the same during the different phases in order to ensure that data are comparable. Monitoring of large waterbirds should be conducted in pre-construction, construction and operational phases of the concerned development.
- 3.8.2 The proposed Shek Wu Hui Water Reclamation Plant location is located less than 200m to Ng Tung River, Sheung Yue River and Shek Sheung River, waterbirds ecological monitoring included pre-construction (i.e. baseline), construction (i.e. impact) and post-construction (i.e. operating) should be requires. The detailed monitoring protocol is listed in *Table 3-8-1*.

Table 3-8-1 Monitoring of Measures to Minimize Disturbance to Waterbirds on the Ng Tung, Sheung Yue and Shek Sheung Rivers

Phase	Methodology
Pre-construction (baseline)	Weekly transect at both high and low tides to identify and enumerate all bird species utilising the river channels for 12 months prior to the commencement of construction.
Construction	Weekly transect at both high and low tides to identify and enumerate all bird species utilising the river channels and identify any sources of actual or potential disturbance to birds due to construction activities throughout the construction period.
Post-construction	Weekly transect at both high and low tides to identify and enumerate all bird species utilising the river channels and identify any sources of actual or potential disturbance to birds due to operational activities for 12 months following the completion of the construction period.

3.8.3 Waterbirds ecological baseline monitoring at Ng Tung River, Sheung Yue River and Shek Sheung River was conducted by DSD between *December 2017* and *June 2019* (total 19 months baseline monitoring), in compliance with the Updated EM&A Manual. Thus, the action and limit levels and responses to evidence of disturbance to waterbirds using in Ng Tung, Sheung Yue and Shek Sheung Rivers will be made reference during construction phase of the Project.

3.9 MONITORING METHODOLOGY FOR WATERBIRDS ECOLOGICAL IMPACT MONITORING

3.9.1 Three transects and seven point count locations were selected at the Ng Tung, Sheung Yue and Shek Sheung River. These locations are shown in Appendix L and summarized in *Table 3-9-1*.

Table 3-9-1 Ecological Monitoring Stations

Monitoring Stations	Descriptions	Influenced by Tidal Action	
Transect T1			
Transect T2			
Point Count Location P1	Along Ng Tung River	No	
Point Count Location P2	Along Ng Tung Kivei	INO	
Point Count Location P3			
Point Count Location P4			
Point Count Location P5	At Shek Sheung River	No	
1 omit Count Location 1 9	(Low-flow Channel)	110	
Transect T3	Along Shek Sheung River &	Yes	
Transect 13	Sheung Yue River	103	
Point Count Location P6	At Shek Sheung River	Yes	
Point Count Location P7	At Intersection between Sheung	Yes	
Form Count Location F /	Yue and Shek Sheung River	1 68	



- 3.9.2 Surveys will be conducted on a weekly basis at both high and low tides (it is considered high tide when tidal levels are above 1.5m and low tide when tidal level are below 1.5m at Tsim Bei Tsui Station).
- 3.9.3 All avifauna species that were seen or heard would be identified and quantified along transects and at point count locations. Survey data would be recorded continuously by the surveyor as they walk along the transects, while survey data of each point count location would be collected for 5-minutes after surveyor reaches the designated point count location.
- 3.9.4 Noticeable behaviours such as breeding, nesting, roosting, feeding and presences of recently fledged juveniles were recorded and reported. In the case which such behaviours were observed for species of conservation importance, the Resident Engineer (RE), the Contractor and the Independent Environmental Checker (IEC) would be immediately notified after the survey such that the Contractor could review the current construction programme and minimize disturbances due to construction activities.

3.10 EVENT ACTION PLAN

Noise

3.10.1 Should non-compliance of the construction noise criteria occur, action in accordance with the Action Plan in **Table 3-10-1** shall be carried out.

Table 3-10-1 Event and Action Plan for Construction Noise

1 able 3-10-1							
Event				Action			T
		ET		IEC		ER	Contractor
Action Level	1.	•	1.	Review the	1.	1	1. Submit noise
Exceedance		and Contractor;		monitoring data		of notification	mitigation
	2.	Carry out		submitted by the		of failure in	proposals to
		investigation;		ET;		writing;	the ER and
	3.	Report the results of	2.		2.	Notify the	IEC and copy
		investigation to the		construction		Contractor;	to the ET;
		IEC, ER and		methods and		1	2. Implement
		Contractor;		proposed remedial		Contractor to	noise
	4.	Discuss with the		measures by the		propose	mitigation
		Contractor and		Contractor, and		remedial	proposals.
		formulate remedial		advise the ET and		measures for	
		measures;		ER if the proposed		the analyzed	
	5.	Increase monitoring		remedial measures		noise problem;	
		frequency to check		would be	4.	Ensure	
		mitigation		sufficient;		remedial	
		effectiveness.	3.	Supervise the		measures are	
				implementation of		properly	
				remedial measures.		implemented.	
		Identify sources.	1.	Discuss amongst	1.	Confirm receipt	1. Take
Exceedance	2.	Inform IEC, ER,		the ER, ET and		of notification	immediate
		EPD and Contractor;		Contractor on the		of exceedance	action to
	3.	Repeat		potential remedial		in writing;	avoid
		measurements to		actions;		Notify the	further
		confirm findings;	2.	Review the		Contractor.	exceedance;
	4.	Increase the		Contractor's	3.	1	2. Submit
		monitoring		remedial action		Contractor to	proposals for
		frequency;		whenever		propose	remedial
	5.	Carry out analysis of		necessary to assure		remedial	action to the
		the Contractor's		their effectiveness		measures for	ER and IEC
		working procedures		and advise the ER		the analyzed	and copy to
		with the ER and		accordingly;		noise problems;	the ET within
		Contractor to	3.	1		Ensure	3 working
		determine possible		implementation of		remedial	days of
		mitigations to be		remedial measures.		measures are	notification;
	_	implemented;				properly	3. Implement
	6.	Inform IEC, ER,			1_	implemented;	the agreed
		EPD and Contractor			5.	If exceedance	proposals;
		the causes and				continues,	4. Resubmit



E4	Action				
Event	ET	IEC	ER	Contractor	
	actions taken for the exceedances; 7. Assess the effectiveness of the Contractor's remedial action with the ER and keep the IEC informed of the results; 8. If exceedance stops, cease additional monitoring.		consider what portion of work is responsible and instruct the Contractor to stop that portion of works until the exceedance is abated.	proposals if problems still not under control; stop the relevant portion of works as determined by the ER until the exceedance is abated.	

Waterbird of Ecological

3.10.2 Should any exceedance encountered during construction phase, action in accordance with the Action Plan listed in *Table 3-10-2* shall be carried out.

Table 3-10-2 Event and Action Plan of Waterbirds of Ecological

Action Level	Response	Limit Level	Response
Construction Phase			
Decline in numbers	Investigate cause and	Decline in numbers	Investigate cause and
of all waterbird	if cause identified as	of all waterbird	if caused identified as
species relative to	related to NDAs	species relative to	related to NDAs
numbers during	1 0	numbers during	project instigate
Baseline Monitoring		Baseline Monitoring	remedial action.
such that the Action	remove or reduce	such that the Limit	
Level response is	source of	Level response is	LVNP management
triggered.	disturbance.	triggered.	measures to improve
			conditions for
			affected species.
Decline in numbers		Decline in numbers	Investigate cause and
of any one waterbird	if cause identified as	of any one waterbird	if caused identified as
species occurring in	related to NDAs	species occurring in	related to NDAs
significant numbers*	1 0	significant numbers*	project instigate
during Baseline	remedial action to	during Baseline	remedial action.
Monitoring such that	remove or reduce	Monitoring such that	Review and adjust
the Action Level		the Limit Level	LVNP management
response is triggered.	disturbance.	response is triggered.	measures to improve
			conditions for
			affected species.

^(*) Waterbird numbers refer to combined numbers using the channels



4. CONSTRUCTION NOISE MONITORING

4.1 GENERAL

4.1.1 The noise monitoring schedule is presented in *Appendix F* and the monitoring results are presented in the following sections.

4.2 RESULTS OF NOISE MONITORING

4.2.1 In the Reporting Period, a total of 5 occasions noise monitoring were carried out at the designated location CP-KTN-NMS5. The sound level meter was set in free-field situation, and therefore, façade correction (+3dB) is added according to acoustical principles and EPD guidelines. The noise monitoring results at the designated locations are summarized in *Tables* 4-2-1. The detailed noise monitoring data is presented in *Appendix G* and the relevant graphical plot shown in *Appendix H*.

Table 4-2-1 Summaries of Noise Monitoring Results of CP-KTN-NMS5

Date	Start Time	L _{Aeq30min} (dB(A))
3-May-24	11:16	60
7-May-24	9:30	60
18-May-24	9:00	64
25-May-24	9:15	64
30-May-24	13:05	61
	Limit Level	75 dB(A)

Note: façade correction +3dB has added according to acoustical principles and EPD guidelines

- 4.2.2 During construction noise monitoring, no rain was encountered and wind speed is below 5m/s and gusts not exceeding 10m/s.
- 4.2.3 As shown in *Table 4-2-1*, the noise level measured at the designated monitoring location was below 75dB(A). Furthermore, there were no noise complaints (Action Level exceedance) received by the RE, Contractor, WSD or EPD in the Reporting Period. Therefore, no Action or Limit Level exceedance was triggered and no corrective action was therefore required.
- 4.2.4 During the reporting period, no construction work was carried out during restricted hours.



5. ECOLOGY WATERBIRD MONITORING

5.1 GENERAL

- 5.1.1 Ecological monitoring for waterbirds shall be performed as transects and point count surveys along Ng Tung River, Sheung Yue River and Shek Sheung River in accordance with general surveying practices.
- 5.1.2 The surveying shall be undertaken by a qualified ecologist and he/she shall be a member of the ET. Throughout the construction period, weekly transect shall be conducted at both high and low tides to identify and enumerate all bird species utilising the river channels and identify any sources of actual or potential disturbance to birds due to construction activities.
- 5.1.3 Since occurrence of waterbirds has distinctive seasonal pattern, the construction phase data for all waterbirds and representative waterbirds shall be compared with the baseline data for the respective month and season. Total number of Waterbirds and six representative Waterbird species are used as an indicator of the level disturbance to water birds at each of the survey location. The representatives of waterbirds are listed in *Table 5-1-1*.

 Table 5-1-1
 Representative Waterbirds

Species Name	Common Name	Chinese Name
Egretta garzetta	Little Egret	小白鷺
Ardea alba	Great Egret	大白鷺
Ardea cinerea	Grey Heron	蒼鷺
Ardeola bacchus	Chinese Pond Heron	池鷺
Bubulcus coromandus	Eastern Cattle Egret	牛背鷺
Phalacrocorax carbo	Great Cormorant	普通鸕鷀

5.2 RESULTS OF WATERBIRDS SURVEY

- 5.2.1 *Four (4)* occasion of waterbirds survey were conducted in the Reporting Month.
- 5.2.2 Abundance and diversity of total bird species and key waterbirds species in the Reporting Month are summarized in **Table 5-2-1** and **Table 5-2-2**.

Table 5-2-1 Total Bird Species and Abundance at Point Count Locations in the Reporting Month

Category	Number of Species	Abundance
All Avifauna	30	381
Waterbirds	9	137

Table 5-2-2 Abundance of Representative Waterbirds at Point Count Locations in the Reporting Month

Common Name	Species Name	Chinese Name	Abundance
Chinese Pond Heron	Ardeola bacchus	池鷺	26
Eastern Cattle Egret	Bubulcus coromandus	牛背鷺	13
Grey Heron	Ardea cinerea	蒼鷺	0
Great Egret	Ardea alba	大白鷺	12
Little Egret	Egretta garzetta	小白鷺	55
Great Cormorant	Phalacrocorax carbo	普通鸕鷀	0

5.2.3 The result was compared with the monthly data, and decline in abundance of waterbird, Chinese Pond Heron and Little Egret were recorded. A table showing the waterbirds abundance comparison with baseline data was provided in **Appendix L**. (Appendix C of the waterbirds survey report).



- As discussed in previous reporting period, the decline of individual waterbird species should not be the result of increased disturbances from the Project or its surrounding on-going projects, as increased disturbance would discourage multiple waterbird species from foraging near the transect and point count locations instead. Thus it is concluded that the decline in the two bird species are not related to the construction works of the Project.
- 5.2.5 In addition, the construction works by other Projects around the survey transects observed in previous month are still active during the reporting month. A playback device for bird calls was seen to be installed near the pond in T1 during the survey in early April 2023 by other Project but the playback device was not switched on during the report month. However, Egret dummies were observed being tied on the trees of the same pond since the survey on 17th October 2023 and may attract roosting ardeids. This may potentially lower the number of waterbirds and representative waterbirds visiting P1 and P2 as the birds would be incentivized to forage away from these two points and in the pond instead.
- Road enhancement and sewerage system upgrade works by other Project along T2 near P3 was observed to operate and be extended to P4 during the survey on 17th April 2024. The use of excavators and crane trucks were also observed on 23rd May 2024 at P4 and P3 respectively, resulting in the increased disturbance level at these count locations.
- 5.2.7 An extension of this sewerage system upgrade was observed to be in operation at the Eastern bank of Shek Sheung River near P5 since the survey in late August 2023. Machinery and stockpiles were observed within its construction area, which may be a potential source of disturbance that discourages birds from foraging near P5.
- 5.2.8 The construction work by other Project near P7 was also observed active throughout the entire reporting month. Piling works of the same construction was also observed at T3, roughly midway between P6 and P7, and since the survey on 11th September 2023, excavators were observed on the opposite bank to the survey transect. Additionally, concrete blocks attached by metal bars were placed in the river next to the piling site were observed during the survey on 29th November 2023. Moreover, a pit construction work was observed during the survey on 5th April 2024.
- 5.2.9 The construction works by other Project, which located in a cleared area between Sheung Yue River and the Sheung Shui Slaughterhouse, was observed to have started since the early January 2024, and involved excavation and drilling works. The excavated pit was seen to be filled halfway during the survey on 31st May 2024.
- 5.2.10 The details of the waterbirds survey for the Reporting Month can be referred to the full waterbirds survey report provided in **Appendix L**.



6. WASTE MANAGEMENT

6.1 GENERAL WASTE MANAGEMENT

Waste management was carried out by an on-site Environmental Officer or an Environmental Supervisor from time to time.

6.2 RECORDS OF WASTE QUANTITIES

- 6.2.1 All types of waste arising from the construction work are classified into the following:
 - Construction & Demolition (C&D) Material;
 - Chemical Waste;
 - General Refuse; and
 - Excavated Soil.
- 6.2.2 The quantities of waste for disposal in this Reporting Period are summarized in *Tables 6-2-1* and *6-2-2* and the Monthly Summary Waste Flow Table is shown in *Appendix I*. Whenever possible, materials were reused on-site as far as practicable.

Table 6-2-1 Summary of Quantities of Inert C&D Materials

Type of Waste	Quantity	Disposal Location
C&D Materials (Inert) (in '000m ³)	0.346	-
Reused in this Contract (Inert) (in '000 m ³)	0	-
Reused in other Contracts/ Projects (Inert) (in '000 m ³)	0	-
Disposal as Public Fill (Inert) (in '000 m ³)	0.346	TM38

Table 6-2-2 Summary of Quantities of C&D Wastes

Type of Waste	Quantity	Disposal Location
Recycled Metal ('000kg)	0	-
Recycled Paper / Cardboard Packing ('000kg)	0	-
Recycled Plastic ('000kg)	0	-
Chemical Wastes ('000kg)	0	-
General Refuses ('000m³)	0.006	SENT



7. SITE INSPECTION

7.1 REQUIREMENTS

7.1.1 According to the approved Updated EM&A Manual, the environmental site inspection shall be formulation by ET Leader. Weekly environmental site inspections should carry out to confirm the environmental performance.

7.2 FINDINGS / DEFICIENCIES DURING THE REPORTING MONTH

- 7.2.1 In the Reporting Month, weekly regular site inspection by the RE, the Main Contractor and ET was carried out on 2, 10, 16, 23 and 30 May 2024 to evaluate site environmental performance of the Contract Works. During the site inspections, no non-compliance was noted.
- 7.2.2 The findings/deficiencies of the Contract Works observed that during the weekly site inspection are listed in *Table 7-2-1*.

Table 7-2-1 Site Observations

Date	Findings / Deficiencies	Follow-Up Status
2 May 2024	No environmental issue was observed during site inspection	NA
10 May 2024	No environmental issue was observed during site inspection	NA
16 May 2024	No environmental issue was observed during site inspection	NA
23 May 2024	Chemical container should be removed or placed inside drip tray.	Chemical container was removed to designated storage area.
30 May 2024	• No environmental issue was observed during site inspection	NA



8. ENVIRONMENTAL COMPLAINT AND NON-COMPLIANCE

8.1 Environmental Complaint, Summons and Prosecution

8.1.1 For the Contract Works, no environmental complaint, summons and prosecution was received in the Reporting Period. The statistical summary table of environmental complaint is presented in *Tables 8-1-1*, 8-1-2 and 8-1-3.

Table 8-1-1 Statistical Summary of Environmental Complaints

Donoutina Donio d	Environmental Complaint Statistics											
Reporting Period	Frequency	Cumulative	Complaint Nature									
1 – 31 May 2024	0	0	NA									

Table 8-1-2 Statistical Summary of Environmental Summons

Donauting Davied	Enviro	onmental Summons Sta	atistics
Reporting Period	Frequency	Cumulative	Complaint Nature
1 – 31 May 2024	0	0	NA

 Table 8-1-3
 Statistical Summary of Environmental Prosecution

Domontina Domina	Environmental Prosecution Statistics										
Reporting Period	Frequency	Cumulative	Complaint Nature								
1 – 31 May 2024	0	0	NA								



9. IMPLEMENTATION STATUS OF MITIGATION MEASURES

9.1 GENERAL REQUIREMENTS

9.1.1 The environmental mitigation measures that recommended in the Implementation Schedule for Environmental Mitigation Measures (ISEMM) in the approved Updated EM&A Manual covered the issues of dust, noise, water and waste and they are summarized presented in *Appendix J*.

9.2 IMPLEMENTATION STATUS OF THE MITIGATION MEASURES IN THE REPORTING PERIOD

9.2.1 The Contract Works shall be implementing the required environmental mitigation measures according to the approved Updated EM&A Manual as subject to the site condition. Environmental mitigation measures implemented by the Main Contractor in this Reporting Month are summarized in *Table 9-1-1*. An as-built drawing of site temporary drainage is shown in *Appendix K*.

 Table 9-1-1
 Environmental Mitigation Measures Implemented in the Reporting Period

Issues	Environmental Mitigation Measures
Air Quality	All vehicles must be washed before leaving the site;
	 Sprayed water during excavation works;
	• Stockpile of dusty material was covered entirely with impervious sheeting
	or sprayed with water so as to maintain the entire surface wet;
	Water spraying on haul road and dry site area was provided regularly; and
	• Where a vehicle leaving the works site is carrying a load of dusty
	materials, the load has covered entirely with clean impervious sheeting;
Constriction	 Keep all vehicles/plants in good condition to minimize noise impact;
Noise	• Shut down the plants when not in used;
	 Provided quiet powered mechanical equipment to use onsite;
	 Avoided using multiple vehicles at the same time as far as practicable
Water	• All the surface runoff are collected to sedimentation pit and tanks for
Quality	sedimentation prior discharged
	• Sand bag bund was provided along the boundary of the site area near Ng
	Tung River to divert the surface runoff to sedimentation pit and avoid
	direct discharge of surface runoff.
	• Standby water pumps were provided on site to pump the runoff water
	collected at pit to the sedimentation tank for sedimentation.
	• Standby sedimentation tanks were provided on site to ensure sufficient
	sedimentation capacity.
	• Complied with the requirement under the discharge license.
	Avoid spilt concrete during concreting works
	Haul road was hard paved to reduce muddy runoff during rainy days.
Waste and	• Disposal of C&D wastes to any designated public filling facility and/or
Chemical	landfill followed a trip ticket system;
Management	 Debris and refuse generated on-site collected regularly;
	• Oils and fuels were stored in designated areas;
	Kept the site tidy and clean.

9.3 TENTATIVE CONSTRUCTION ACTIVITIES IN THE COMING MONTH

- 9.3.1 The tentative construction works schedule of the Contract Works under FEP in the coming month are listed below:
 - ReWPS (Pump Hall & Pump sump) construction of Permanent Fence Wall, installation of Architectural Canopy and Fins, installation of Floor Tile of RWPS Roof
 - Installation of Permanent Gate
 - External Works at Site-wide Area
 - HCF Landscape Area on roof



9.4 KEY ISSUES FOR THE COMING MONTH

9.4.1 Key issues to be considered in the coming month for the Contract Works under FEP include:

Fence wall construction and cable laying work at SWHWRP

- Cover the excavated material from pipe laying work with impervious sheet to avoid water quality impact during rainy days.
- Restrict operation time of PME from 07:00 to 19:00 on any working day;

General

- Ensure the sand bag bund at site boundary near the Ng Tung River is properly maintained to avoid muddy discharge during heavy rain;
- Ensure sufficient capacity of sedimentation pit and tanks for wastewater sedimentation;
- Ensure all surface runoff are diverted to sedimentation pit and tanks properly;
- Sufficient stock of standby pump should be available on site for pumping the runoff water/wastewater to the sedimentation tank.
- Cover the dusty stockpile on site to reduce potential fugitive dust quality impact;
- Spraying water at dry haul road more frequently to reduce dust generation;
- All the vehicles should be properly washed prior leaving the site;
- Use Quiet powered mechanical equipment (QPME) whenever applicable;
- Minimize the number of plants used at the same time to reduce cumulative noise impact;
- Proper management of general refuse and chemical waste generated on site.
- Keep review the temporary drainage system on site during rainy reason
- Chemical label for chemical container should be regularly checked and provided.
- Sufficient secondary containment for chemical containers should be provided at work area.



10. CONCLUSIONS AND RECOMMENDATIONS

10.1 CONCLUSIONS

- 10.1.1 This is 30th monthly EM&A report presenting the monitoring results and inspection findings for the Reporting Period from 1 to 31 May 2024.
- 10.1.2 No noise complaint (which is an Action Level exceedance) was received and no construction noise measurement results that exceeded the Limit Level were recorded in the Reporting Period. No NOEs or the associated corrective actions were therefore issued.
- 10.1.3 Five (5) occasions of the weekly waterbirds survey has been taken in the Reporting Period. Although decline in waterbirds were recorded in the Reporting Period, the cause of decline was considered unlikely due to the Project. No action and limit level exceedance was considered triggered in the Reporting Month.
- 10.1.4 No documented complaint, notification of summons or successful prosecution was received by either the RE or WSD or the Main Contractor.
- 10.1.5 Weekly site inspection by the RE, ET and the Main Contractor had carried out on 2, 10, 16, 23 and 30 May 2024. The mitigation measures implemented was considered satisfactory. No non-compliance observed during the site inspection.

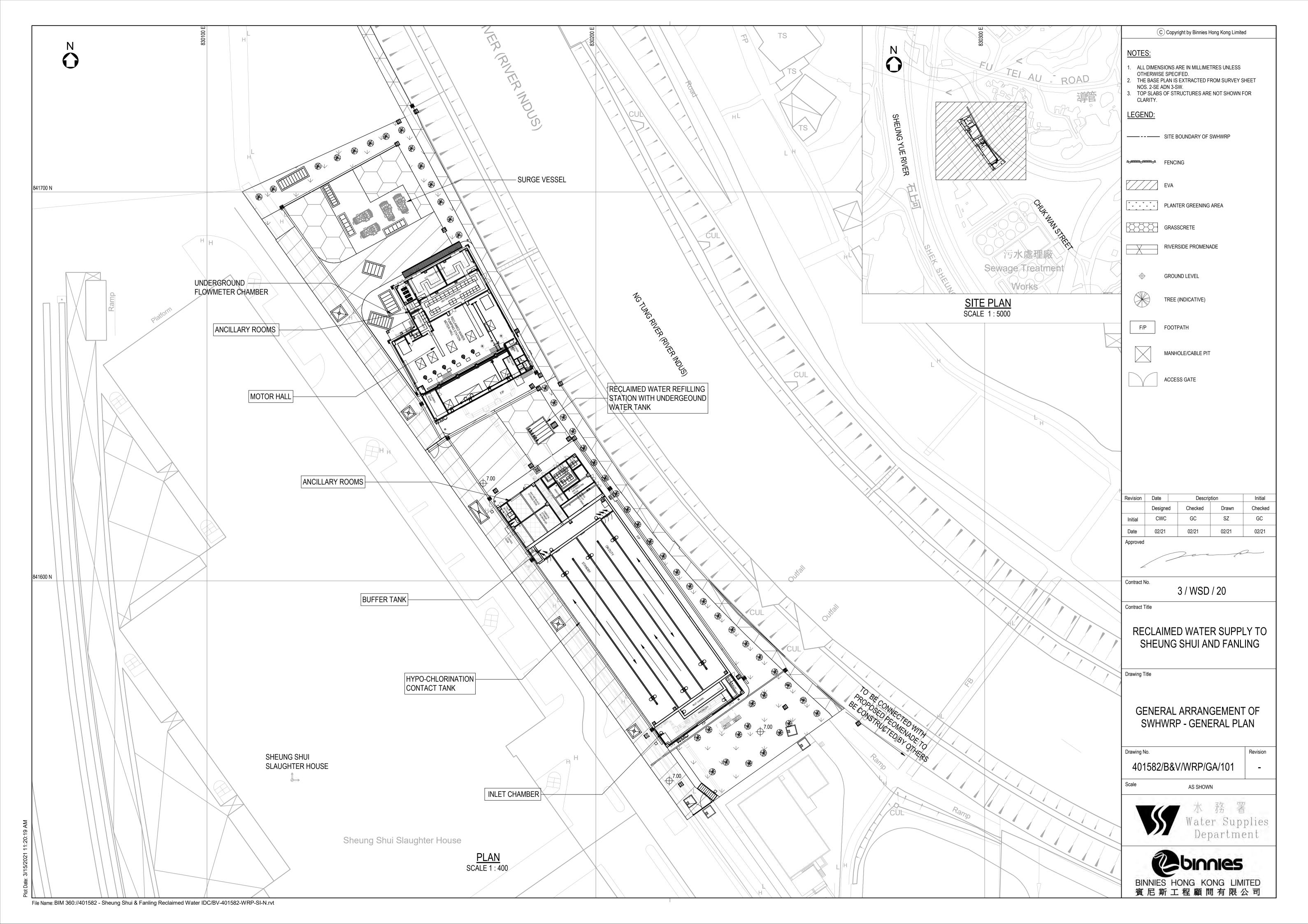
10.2 RECOMMENDATIONS

- 10.2.1 E&M work at ReWPS & HCF, and fence wall construction work at SWHWRP will be the major construction work in the coming month. The Contractor should pay attention to potential water quality impact from fence wall construction work and waste impact from E&M Work, and implement mitigation measures according to the ISEMM.
- 10.2.2 As the coming month will be wet season, the Contractor was general reminded to paid attention to water quality mitigation measures such as ensure sufficient wastewater treatment facilities capacity is provided on site and keep review on the temporary drainage system to avoid water quality impact arise from the Project.
- 10.2.3 The Contractor was reminded to pay attention to the key issues for the coming month mentioned in Section 9.4.



Appendix A

Location of Shek Wu Hui Water Reclamation Plant



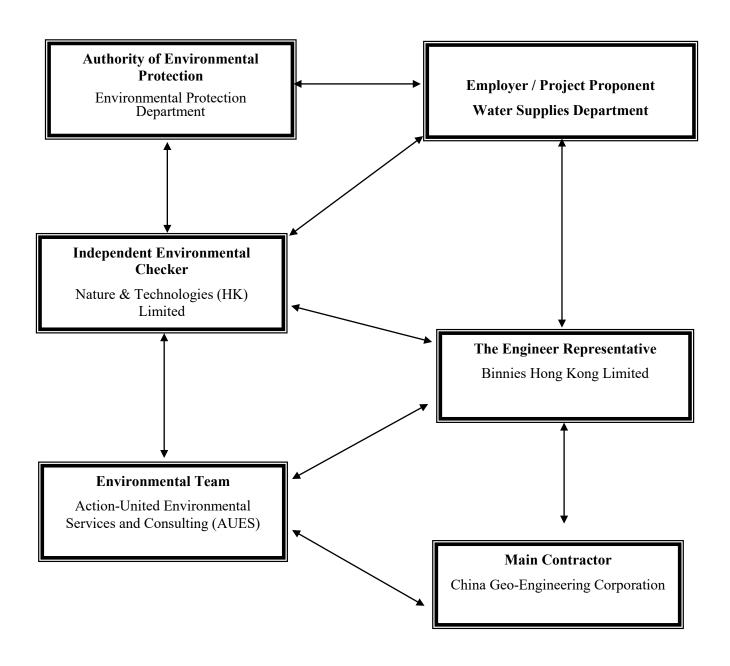


Appendix B

Project Organization



Project Organization Chart





Contact Details of Key Personnel for the Project

Organization	Project Role	Name of Key Staff	Tel No.	Email
WSD	Project Proponent	Tim Wong	2830 5638	tim_cw_wong@wsd.gov.hk
Binnies	Senior Resident Engineer	Anny Yuen	2608 7380	sre.3wsd20@gmail.com
Binnies	Resident Engineer	Chester Chan	2608 7380	chancw@binnies.com
N&T	Independent Environmental Checker	Vega Wong	2877 3122	vegawong@nt.com.hk
CGC	Site Agent	Wong Fai	9785 2545	3wsd20@gmail.com
CGC	Environmental Officer	Edward Tse	9612 5536	3wsd20@gmail.com
AUES	Environmental Team Leader	T. W. Tam	3059 6059	twtam@fordbusiness.com
AUES	Environmental Consultant	Martin Li	3059 6059	martinli@fordbusiness.com


Legend:

WSD (Employer) – Water Supplies Department
Binnies (Engineer Representative) – Binnies Hong Kong Limited
CGC (Main Contractor) – China Geo-Engineering Corporation
N&T (IEC) – Nature & Technologies (HK) Limited
AUES (ET) – Action-United Environmental Services and Consulting (AUES)




Appendix C

Master Construction Program and Site Overview Photo in the Reporting Period




) Ta	sk Name				Duration	Start	Finish	% Complete	2022		2023	2024		2025	2026
ı a								·		Q3 Q4		3 Q4 Q1		Q1 Q2 Q3	
49	Selection of subcontractor				30 days	9/6/22	8/7/22	0%		_					
50	Selection of Subcontractor				90 days	9/7/22	6/10/22	0%		<u> </u>					
51	Submission and acceptar	• • • • • • • • • • • • • • • • • • • •	ge		60 days	9/7/22	6/9/22	0%							
52	Selection of subcontracto	or			30 days	7/9/22	6/10/22	0%							
53	Selection of Subcontractor	for Mainlaying Works			442 days	24/1/22	10/4/23	0%							
54	Submission and acceptar	nce of subletting packag	ge - open trench (for Secti	on 4)	40 days	24/1/22	4/3/22	0%							
55	Selection of subcontracto	or - open trench (for Se	ection 4)		7 days	5/3/22	11/3/22	0%	*						
56	Submission and acceptar	nce of subletting packag	ge - open trench (for Secti	on 5)	43 days	20/4/22	1/6/22	0%	_)					
57	Selection of subcontracto	or - open trench (for Se	ection 5)		14 days	2/6/22	15/6/22	0%	i						
58	Submission and acceptar	nce of subletting packag	ge - open trench (SC-028)		30 days	6/7/22	4/8/22	0%							
59	Selection of subcontracto	or - open trench (SC-02	8)		14 days	5/8/22	18/8/22	0%							
60	Submission and acceptar	nce of subletting packag	ge - open trench (Shek Wu	u Hui) (SC-035)	21 days	26/9/22	16/10/22	0%							
61	Selection of subcontractor	or - open trench (Shek \	Wu Hui) (SC-035)		7 days	17/10/22	23/10/22	0%							
62	Submission and acceptar	nce of subletting packag	ge - open trench (Remaini	ng) (SC-036)	21 days	3/10/22	23/10/22	0%							
63	Selection of subcontractor				7 days	24/10/22	30/10/22	0%							
64	Submission and acceptar				21 days	31/10/22	20/11/22	0%							
65	Selection of subcontractor				7 days	21/11/22	27/11/22	0%		*					
66	Submission and acceptar		ge - trenchless (SC-029)		40 days	21/10/22	29/11/22	0%							
67	Selection of subcontractor				7 days	30/11/22	6/12/22	0%							
68	Submission and acceptar				40 days	21/10/22	29/11/22	0%							
69	Selection of subcontractor				7 days	30/11/22	6/12/22	0%							
70	Submission and acceptar				90 days	7/12/22	6/3/23	0%							
71	Selection of subcontractor				7 days	7/3/23	13/3/23	0%							
72	Submission and acceptar				21 days	14/3/23	3/4/23	0%			1				
73	Selection of subcontractor				7 days	4/4/23	10/4/23	0%							
74	Selection of Supplier for Su		·		35 days	13/12/21	16/1/22	0%	_		•				
75	Submission and acceptar		ge .		21 days	13/12/21	2/1/22	0%							
76 76	Selection of subcontractor		βc		14 days	3/1/22	16/1/22	0%							
77	Selection of Supplier for Co				47 days	3/1/22 7/12/21	22/1/22	0%	_						
78	Submission and acceptar	-	πρ		33 days	7/12/21	8/1/22	0%							
78 79	Selection of subcontractor		βc					0%							
	Selection of Subcontractor Selection of Environment T				14 days	9/1/22	22/1/22		_						
80			~~		35 days	1/11/21	5/12/21	0%	_						
81	Submission and acceptar		Re		21 days	1/11/21	21/11/21	0%							
82	Selection of Environment	ı ream			14 days	22/11/21	5/12/21	0%							
83	BEAM Plus				1208 days	1/12/21	22/3/25	0%							
84	Submission and acceptar		ge		90 days	1/12/21	28/2/22	0%							
85	Selection of BEAM plus o				21 days	1/3/22	21/3/22	0%							
86	BEAM Plus PA submission				210 days	22/3/22	17/10/22	0%	_						
87	BEAM Plus FA submission	n			540 days	30/9/23	22/3/25	0%							
88	BIM				1536 days	16/12/21	28/2/26	0%							
89	Submission and acceptar		ge		90 days	16/12/21	15/3/22	0%							
90	Selection of BIM consulta				21 days	16/3/22	5/4/22	0%	1						
91	•		oordination and production	n)	1425 days	6/4/22	28/2/26	0%	_						
92	Selection of Contractor's De				28 days	1/2/22	28/2/22	0%	н						
93	Submission and acceptar		ge		14 days	1/2/22	14/2/22	0%	-						
94	Selection of Contractor's	Designer			14 days	15/2/22	28/2/22	0%	*						
95	Selection of Independent C	Checking Engineer (ICE)	for Permanent Works (fo	undation)	28 days	1/2/22	28/2/22	0%	н				<u> </u>		
-															
		Task	I	nactive Task		Mar	nual Summary Rollur		External Milestone	♦	Manua	l Progress			
roject: 3	BWSD20 Programme	Split	I	nactive Milestone	♦	Mar	nual Summary		Deadline	•					
rogran	nme Rev. 27	Milestone	♦ I ₁	nactive Summary			t-only	С	Critical						
_	1 March 2024)	Summary		Manual Task			sh-only	3	Critical Split						
•	,	Project Summary		Ouration-only			ernal Tasks		Progress						
		1 10 Joe Summed y	- u L	Zurauon-omy		LXII	11101 1 03N3		1108103						

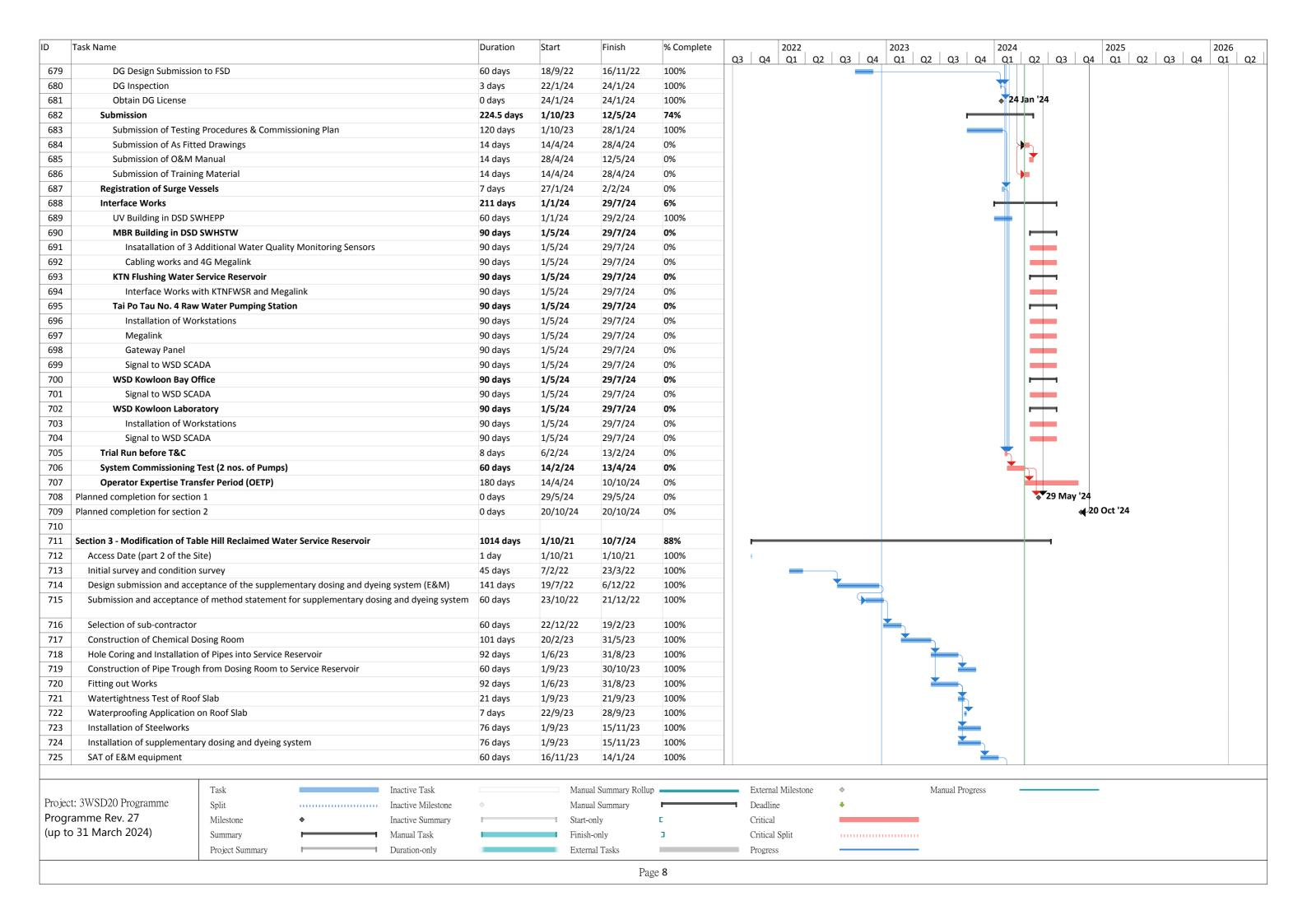



Ta	ask Name				Duration	Start	Finish	% Complete	Q3 Q4	2022 Q1 Q2	. Q3 (023 Q1 Q2	2 Q3	Q4	2024 Q1 (Q2 Q3	Q4 C	025 01 Q2 Q		026 Q1
311	Water Pumping and (Cleaning of Flooded Pum	np Hall		14 days	8/9/23	21/9/23	100%							-				. , ., .	, -, ,	
312	Remedial Works for D	Damaged Fitting out at P	ump Hall due to Black	Rainstorm	40 days	22/9/23	31/10/23	100%													
313	Pump Sump				152 days	16/6/23	15/11/23	100%						*							
314	Trial of Watertightne	ss Test			7 days	16/6/23	23/6/23	100%						•							
315	Additional Modification	on Works of Dividing Wa	alls		98 days	24/6/23	30/9/23	100%							-						
316	Water Infilling & Abs	oprtion			9 days	1/10/23	10/10/23	100%													
317	Watertightness Test				7 days	10/10/23	17/10/23	100%													
318	Application of Water	proofing Materials			28 days	18/10/23	15/11/23	100%							*						
319	Site Clearance				28 days	18/10/23	15/11/23	100%													
320																					
321	Construction of RC struc	cture of HCF			252.5 days	28/8/22	7/5/23	100%			-										
322	Construction of Supe	erstructure (above groun	nd) - Grid Line 1-3		192.5 days	27/10/22	7/5/23	100%			+	•									
351		erstructure (above groun			208 days	28/8/22	24/3/23	100%			<u>+</u>										
394	Backfilling of general fill				90 days	24/3/23	22/6/23	100%			-		+	_							
395	Roof Works		, : : ::::::::::::::::::::::::::::::::		405.5 days	13/6/23	22/7/24	72%							-						
396	Water tightness test	for roof slab of HCF			14 days	13/6/23	27/6/23	100%									-				
97		r proofing system at roo	f slab of HCF		14 days	27/6/23	11/7/23	100%													
98	Construction of Scree		. 2.00 0. 1101		14 days	11/7/23	25/7/23	100%													
399	Construction of Drain				30 days	25/7/23	24/8/23	100%						1							
100		oof Opening at Outlet Ch	hannel		60 days	5/10/23	3/12/23	100%													
101		oof Opening at Inlet Cha			60 days	5/10/23	3/12/23	100%													
102	Construction of Main		iiiiei		21 days	1/3/24	21/3/24	100%													
.03	Laying of Root Barrier				14 days	22/3/24	4/4/24	100%													
04	Deposition of Aggrega					5/4/24	18/4/24	100%													
					14 days												•				
105	Laying of Geotextile a				14 days	19/4/24	2/5/24	0%									<u>}</u>				
106	Deposition of Planting				21 days	3/5/24	23/5/24	0%									1				
107	Construction of Other	r Footpaths			60 days	24/5/24	22/7/24	0%													
804	Contact Tank				251.5 days	24/3/23	30/11/23	100%					\Box								
09	Overall water retaining	-			12 days	24/3/23	5/4/23	100%					•								
10		creeding to Level the Gr	ound Slab		7 days	13/11/23	20/11/23	100%													
411	Application of Water				30 days	1/11/23	30/11/23	100%													
112	Detailed Design for Inter	nal Façade Treatment fo	or Assess Road and Into	erior Fitting for Interna	al 60 days	19/6/23	17/8/23	100%													
413	Rooms Fitting out Works for Rooms	ome			180 days	24/3/23	20/9/23	100%					\downarrow		.						
414	Steelworks	01113			194 days	7/8/23	16/2/24	100%								Щ. ∣					
127	Black Rainstorm Signal (on 9 Santambar 2022			54 days	8/9/23	31/10/23	100%						1	_	∏"					
			Callon		-										_						
128		Cleaning of Flooded Pipe		k Painctarm	14 days	8/9/23	21/9/23	100%													
129		Damaged Fitting out at Plant All Mater		יע ווווסרטוווו	40 days	22/9/23	31/10/23														
130		ed Waterproofing Mater	riais for Contact Tank		31 days	1/10/23	31/10/23	100%													
131	Additional Corridor at Ch		Makau Commbo by 14/05		45 days	1/10/23	15/11/23	100%		-											
132	Provisional of Fire Servi	-		stor Cursali.	723.5 days	1/5/22	23/4/24	99%								1					
133		mission for Fire Service,			60 days	1/5/22	29/6/22	100%													
134		e of WWO542 submission	n by WSD due to EVA I	ssue	304 days	30/6/22	29/4/23	100%													
435	Re-Submission of WV				90 days	30/4/23	28/7/23	100%													
436	Acceptance of WWO				90 days	29/7/23	26/10/23	100%								+					
437	Provision of water su				7 days	16/4/24	23/4/24	0%													
438	Construction of roadwo				493.5 days	22/6/23	27/10/24	72%										_			
139	Construction of fence	e wall			180 days	20/2/24	18/8/24	45%									-				
		Task		Inactive Task		Mar	nual Summary Rollup		Externa	al Milestone	♦			Manual P	rogress	_					
roject:	3WSD20 Programme	Split		Inactive Milestone	♦		nual Summary	-	Deadlir												
	nme Rev. 27	Milestone	•	Inactive Summary			t-only	С	Critical												
_	31 March 2024)	Summary		Manual Task			sh-only	3	Critical												
•	•	Project Summary		Duration-only			ernal Tasks		Progres												
		1 Toject Summary		Durauon-omy		LAIC	CARD I HORO		1 10g1CS	,,,											

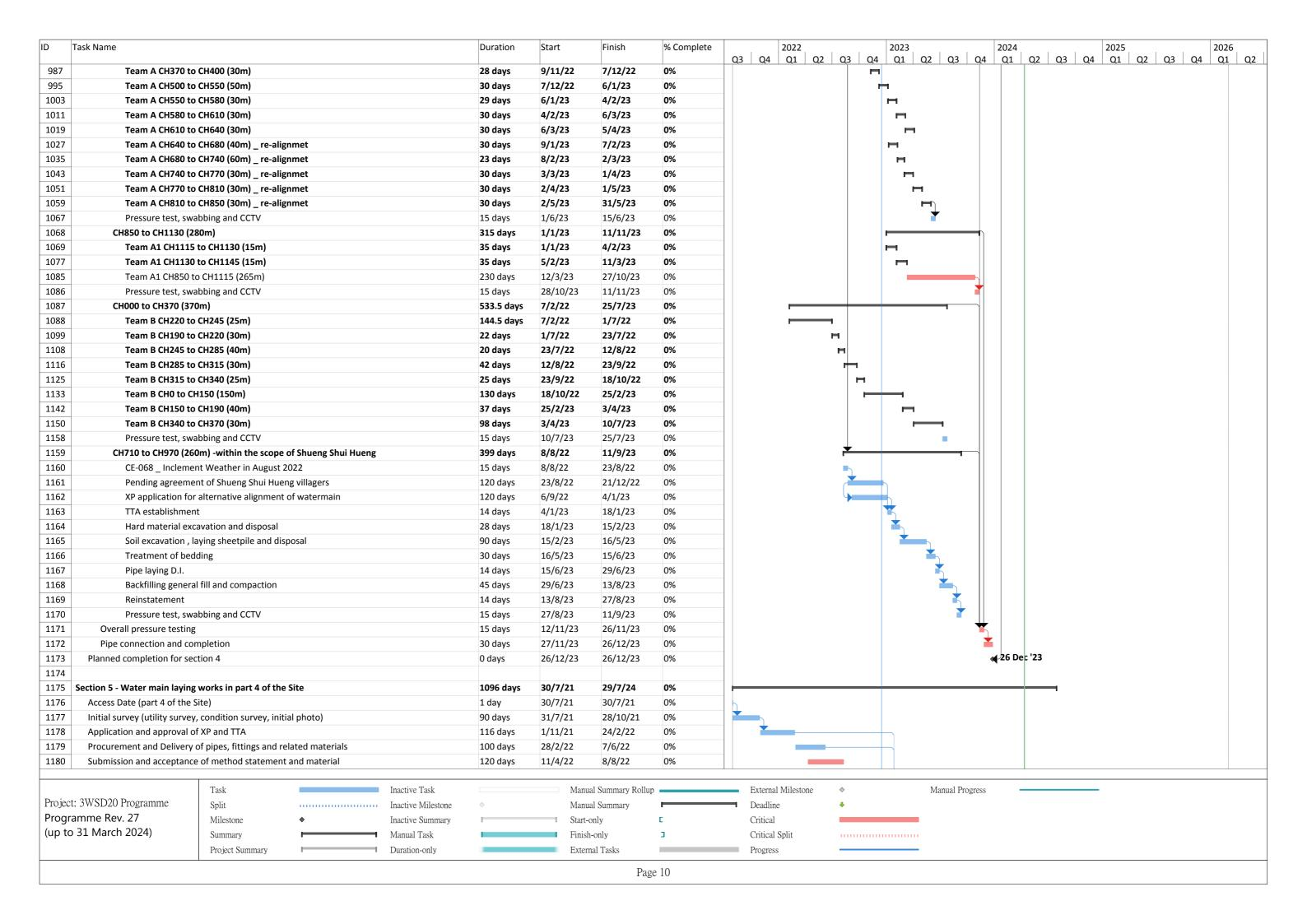
Task Name					Duration	Start	Finish	% Complete	Q3 Q4 Q1 Q2	2 Q3 Q4	2023 Q1 Q2	2 03	Q4 20	024 Q1 Q2	Q3 Q4 Q1	Q2 Q3 Q4 2
140 U	Jpper Wall at Surge Ves	sel Area			30 days	21/3/24	20/4/24	30%	20 2. 21 02		\ \ \ \ \ \ \ \ \ \ \ \ \ \ \ \ \ \				25 41 41	
41 U	Jpper Wall near Ng Tun	g River			60 days	20/2/24	20/4/24	80%								
12 U	Jpper Wall near STW				30 days	20/4/24	20/5/24	0%	1							
43 Fa	abrication of Entrance	ates and Logo F	eature		60 days	21/3/24	20/5/24	80%								
44 In	nstallation of Gate 1 an	l Gate 2			7 days	20/5/24		0%	1							
45 Fa	abrication of steelwork	5			60 days	21/3/24		80%	1							
	nstallation of wall finish	es and steelwork	is .		90 days	20/5/24		0%	1							
47 Cons	struction of River Pron	enade			180 days	1/5/24	27/10/24	0%								
148 D	Detailed design of River	Promenade			90 days	1/5/24	29/7/24	0%	-							
	Construction of River Pr				90 days	30/7/24		0%	-							
	struction of undergrou	nd utilities			306 days	22/6/23		99%	-							
	Construction of CLP Dra				45 days	22/6/23		100%	-							
	EVA near Slaughter Hou				101 days	22/6/23		100%	-							
153	Fence Wall Footing	- -			45 days	22/6/23		100%	1			<u></u> '	[]]			
154	UU and Chambers				45 days	6/8/23	20/9/23	100%	-							
155	Backfilling of Type B	/aterial			7 days	20/9/23		100%	-				 			
		naterial							+				$\ \ $			
156 157	Concreting of EVA				4 days	27/9/23		100%	-							
	Surge Vessel Area				107 days	1/10/23		100%	-			'				
158	Fence Wall Footing				42 days	1/10/23		100%	-				T			
159	UU and Chambers				100 days	1/10/23		100%	-					.		
160	Backfilling of Type B	/laterial			7 days	9/1/24	16/1/24	100%	-				 			
	near STW				191 days	15/10/2		96%	-							
162	Fence Wall Footing				39 days	15/10/23		100%					 			
463	UU and Chambers				39 days	15/10/23		100%	1							
164	Construction of Addi		er Room		60 days	23/11/23		100%						<u> </u>		
465	Backfilling of Type B				7 days	22/1/24		100%								
166	Excavation & Installa			Room	21 days	29/1/24		100%								
167	Falsework Dismantlin	g inside Water N	leter Room		10 days	22/1/24		100%)		
168	FS Pipe Installation in	side Water Mete	r Room		30 days	1/2/24	2/3/24	100%								
169	Plumbing and BS Inst	allation inside W	ater Meter Room		45 days	2/3/24	16/4/24	90%								
470	Fitting out Works for	Water Meter Ro	om		7 days	16/4/24	23/4/24	0%								
471 R	Riverside				141 days	1/10/23	19/2/24	100%				i	 	-		
472	Fence Wall Footing				60 days	1/10/23	30/11/23	100%								
173	HKT Cable Drawpits a	nd Ducts			60 days	1/10/23	30/11/23	100%]							
474	Water Refilling Statio	n			60 days	30/11/23	3 29/1/24	100%	1							
175	Drainage & Sewerage				60 days	30/11/23	3 29/1/24	100%	1							
476	Construction of Sewa		Wo up to Boundary \	Vall	7 days	29/1/24		100%	1							
477	Backfilling of Type B		. ,		14 days	5/2/24	19/2/24	100%	1							
	al Finishing Works				342.5 days	15/8/23		44%	1			 - -				
	ign submission and fab	ication of steely	vork system for the	luminum fin	90 days	1/10/23		100%	1				┍┼┼┼┼┪║			
	Detailed Design for Exte				30 days	1/10/23		100%	1							
	Design submission of ste				30 days	1/10/23		100%	1				 			
	Design submission of ste				30 days	31/10/23		100%	1							
	abrication of vertical al				30 days	31/10/23		100%	1							
	abrication of horizonta				30 days	30/11/23		100%	-							
	allation of architectura		🕶		342.5 days	15/8/23		35%	1			\ _				
	nstallation of architect		WPS		240 days	1/10/23		59%	1							
487	Laying of artificial gra			e and CLD rooms	60 days	1/10/23		100%	-					_ '		
07	Laying Of artificial gra	ince the at the SI	ues or sidugnter nous	e and CLY 100ff18	ou days	1/10/23	30/11/23	100%								
	Tas	(Inactive Task		N	Manual Summary Rollup		External Milestone	♦		Manual Pro	ogress			
roject: 3WSD20 Pro							Manual Summary		Deadline	•			-			
rogramme Rev. 2		estone	•	Inactive Summary			tart-only	Е	Critical							
up to 31 March 2	2024)	mary		Manual Task			inish-only	3	Critical Split							
1		-					-	_								
	Pro	ect Summary	U	Duration-only		E	External Tasks		Progress							



D Task Name	2				Duration	Start	Finish	% Complete	2022 Q3 Q4 Q1 Q2	Q3 Q4 Q1	3 _{Q2} _{Q3} ₀	2024 Q4 Q1	02 03	2025 Q4 Q1 Q2	20 2
608 SA	SAT of MCC & DCS				21 days	26/4/24	16/5/24	50%		, , , ,			<u> </u>		, , \ , , \
609 In	Installation of Instru	mentation and Monito	ring Stations		135 days	11/9/23	23/1/24	100%			_				
610 S	SAT of Instrumentati	on and Monitoring Sta	tions		21 days	24/1/24	13/2/24	95%							
611 In	Installation of ELV Sy	stem (CCTV & Access 0	Control)		60 days	23/4/24	22/6/24	30%							
612 S/	SAT of ELV System (C	CCTV & Access Control)			21 days	22/6/24	13/7/24	0%							
613 In	Installation of Plumb	ing & Drainage Equipm	nent		330 days	16/6/23	11/5/24	90%							
614 S	SAT of Plumbing & D	rainage Equipment			21 days	11/5/24	1/6/24	20%							
615 In	Installation of PV Par	nels			150 days	16/10/23	14/3/24	100%	-		_				
616 SA	SAT of PV Panels				21 days	14/3/24	4/4/24	0%	-				1		
617 In	Installation of LV Swi	tchborad / MCC			165 days	14/11/23	26/4/24	95%							
618 SA	SAT of LV Switchbora	nd / MCC			21 days	27/4/24	17/5/24	40%							
619 In	Installation of Flowm	eter and BV for DN450	Overflow Pipe		14 days	23/1/24	5/2/24	100%	-						
620 SA	SAT of Flowmeter an	d BV for DN450 Overfl	ow Pipe		21 days	6/2/24	26/2/24	0%							
		d Water Pumps (6 No	•		232 days	8/9/23	26/4/24	91%			-				
		al on 8 September 202			1 day	8/9/23	8/9/23	100%	1		Ь.				
		tion on the Flooded Pu			13 days	9/9/23	21/9/23	100%							
		Reparing based on Inv			3 days	22/9/23	24/9/23	100%	1		7				
	Delivery of Parts	F - 0 - 2-2-2 - 1.11v	. 0		60 days	25/9/23	23/11/23	100%	-		1	-,			
	Detailed Investigation	on			34 days	25/9/23	28/10/23	100%	-						
	KTN Pump Repairing				48 days	29/10/23		100%							
	TBH Pump Repairing				64 days	15/12/23		100%			'				
	KTN Pump Installation				94 days	1/11/23	2/2/24	100%	-		ı				
647	•	ກp No.1 (Good Conditi	on)		28 days	1/11/23	28/11/23	100%			1				
648	SAT for Pump No.		J.,		18 days	13/1/24	30/1/24	100%	-						
649		np No.2 (Repaired)			28 days	29/11/23	26/12/23	100%	-						
650	SAT for Pump No.				18 days	27/12/23	13/1/24	100%	-			T_			
	•	np No.3 (Repaired)			28 days	16/12/23	13/1/24	100%	-						
651															
652 T	SAT for Pump No.				21 days	13/1/24	2/2/24	100%							
	TBH Pump Installation of Du				105 days	13/1/24	26/4/24	57%							
654		mp No.1 (Repaired)			28 days	13/1/24	9/2/24	100%							
655	SAT for Pump No.				21 days	6/4/24	26/4/24	0%							
656		mp No.2 (Repaired)			28 days	10/2/24	8/3/24	100%							
657	SAT for Pump No.				21 days	6/4/24	26/4/24	0%							
658		mp No.3 (Repaired)			28 days	9/3/24	5/4/24	100%							
659	SAT for Pump No.				21 days	6/4/24	26/4/24	0%					f		
	ver Energization Rel				446 days	24/10/22		0%		•					
	DG Inspection Rela				668 days	1/8/22	29/5/24	90%							
	VAC Design Submissi				60 days	1/8/22	29/9/22	100%							
	FS related statutory				60 days	1/8/22	29/9/22	100%							
		al Building Plan (GBP) t			60 days	1/8/22	29/9/22	100%							
			d Sealing off Roller Shut	ter Opening	30 days	1/11/23	30/11/23	100%							
	Completion of FS Wa				0 days	23/4/24	23/4/24	90%					23 Apr '24		
	Completion of MVAC				0 days	2/4/24	2/4/24	100%					2 Apr '24		
	Completion of EVA L				0 days	28/4/24	28/4/24	90%					28 Apr '24		
	Direct Link Cabling to				150 days	30/11/23	28/4/24	90%							
676 Sı	Submission of FSI 31	4 & 501			1 day	1/5/24	1/5/24	0%					1		
677 Ta	Target FS Inpsection				14 days	2/5/24	15/5/24	0%							
678 O	Obtain FSD approval	letter (Form FS172 Fire	e Certificate)		14 days	16/5/24	29/5/24	0%					Y		
		Task		Inactive Task		Ma	anual Summary Rollup)	External Milestone	♦	Manual Progr	ess -			
Project: 3WSD20	O Programme	Split					anual Summary		Deadline	•					
Programme Rev	_	Milestone	*	Inactive Summary			art-only	E	Critical		_				
up to 31 March		Summary	·	Manual Task			nish-only	3	Critical Split		_				
- 12 0 = 11101 CI	,														
		Project Summary		Duration-only		EX	ternal Tasks		Progress						







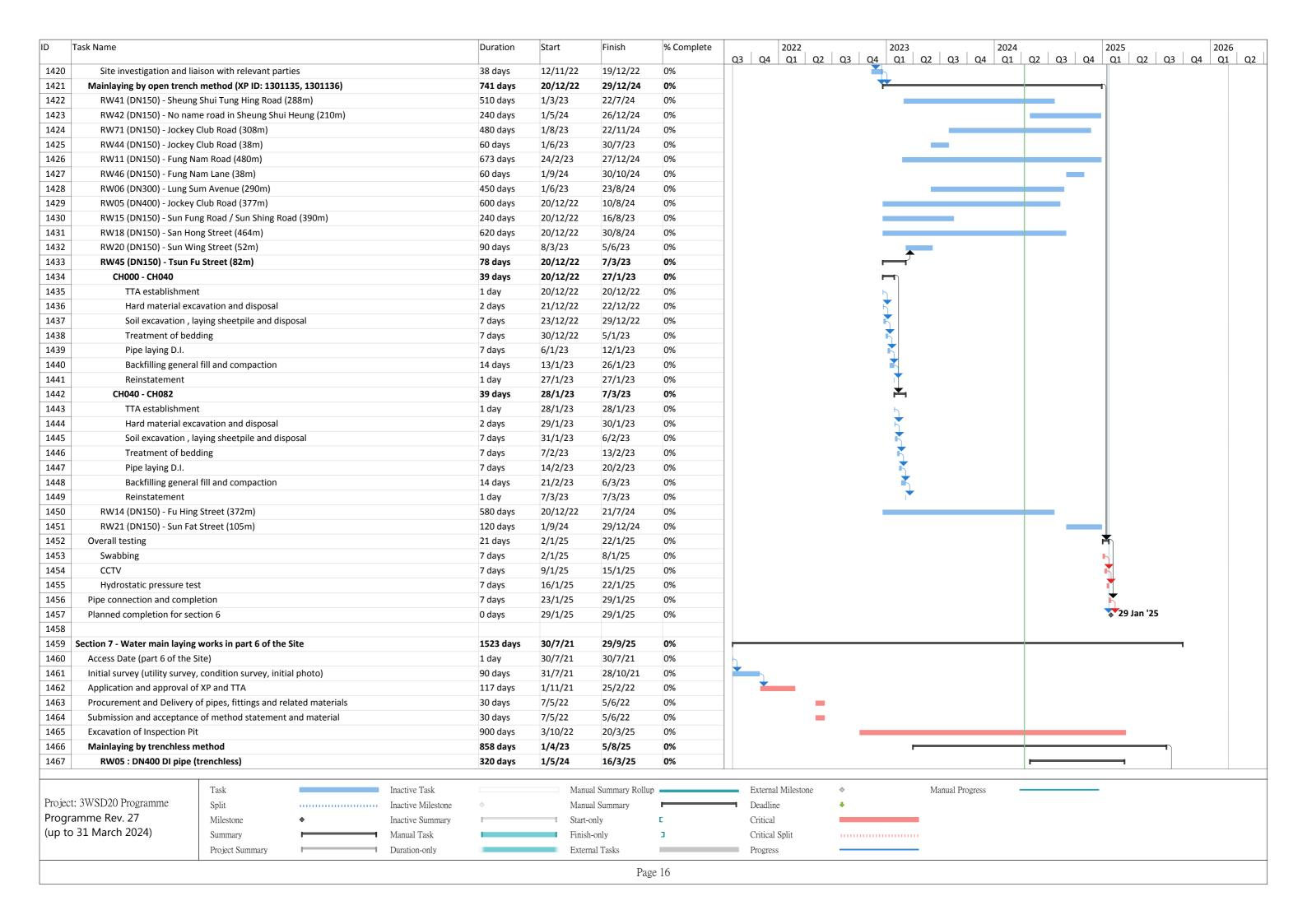
Task Name	e		Duration	Start	Finish	% Complete	Q3 Q4 Q1 Q2	2023 2 Q3 Q4 Q1	02 03 04	2024 Q1 Q2		2025 Q1 Q
1 Submi	ission and acceptance	of method statement and temp work design for trenchless works	30 days	31/12/22	29/1/23	0%	<u> </u>	2 05 04 01	<u> </u>	<u> </u>	და Q4	<u> </u>
2 Excava	ation of Inspection Pit		600 days	1/9/22	22/4/24	0%						
Mainla	aying by trenchless me	ethod (RW04)	519 days	30/1/23	1/7/24	0%		,				
	/04 : DN450 DI pipe (tr		519 days	30/1/23	1/7/24	0%		*				
	Wo Tai Street (70m) -		127 days	30/1/23	5/6/23	0%		-	—			
	TTA implementatio		1 day	30/1/23	30/1/23	0%	1	, , , , , , , , , , , , , , , , , , ,				
		ing pit and receiving pit	45 days	31/1/23	16/3/23	0%		<u> </u>				
	Trenchless works a		45 days	17/3/23	30/4/23	0%	-					
	Manhole / Chambe	· · · · ·		1/5/23		0%	1		—			
			21 days		21/5/23		1		-			
	Backfilling and com	paction	14 days	22/5/23	4/6/23	0%	-		•			
	Reinstatement		1 day	5/6/23	5/6/23	0%	4		_5			
	Ma Sik Road (70m) - T		128 days	7/5/23	11/9/23	0%	_					
	TTA implementatio	n	1 day	7/5/23	7/5/23	0%	_		4			
	Contruction of jack	ing pit and receiving pit	45 days	8/5/23	21/6/23	0%			_			
	Trenchless works a	nd pipe laying	45 days	22/6/23	5/8/23	0%			—			
	Manhole / Chambe		21 days	6/8/23	26/8/23	0%			*			
	Backfilling and com		14 days	27/8/23	9/9/23	0%	1		*			
	Reinstatement	•	2 days	10/9/23	11/9/23	0%	1					
	Luen Chit Street (70m) - TRM Method	128 days	13/8/23	18/12/23	0%	1		,	,		
)	TTA implementatio			13/8/23	13/8/23	0%	-			.		
_			1 day			0%	-					
		ing pit and receiving pit	45 days	14/8/23	27/9/23		4					
	Trenchless works a		45 days	28/9/23	11/11/23	0%				.		
	Manhole / Chambe		21 days	12/11/23	2/12/23	0%	-		×.	<u> </u>		
	Backfilling and com	paction	14 days	3/12/23	16/12/23	0%	_		i	<u>5</u>		
	Reinstatement		2 days	17/12/23	18/12/23	0%			_	5		
	Luen Sum Road (70m)	- TBM Method	128 days	19/11/23	25/3/24	0%			-			
	TTA implementatio	n	1 day	19/11/23	19/11/23	0%			\			
	Contruction of jack	ing pit and receiving pit	45 days	20/11/23	3/1/24	0%						
	Trenchless works a		45 days	4/1/24	17/2/24	0%				± ,		
	Manhole / Chambe		21 days	18/2/24	9/3/24	0%	1			<u>*</u>		
	Backfilling and com		14 days	10/3/24	23/3/24	0%	1					
	Reinstatement	r	2 days	24/3/24	25/3/24	0%	1			_ }		
-	Fanling Lau Road (70n	a) - TRM Method	128 days	25/2/24	1/7/24	0%	-					
	TTA implementatio			25/2/24		0%	1					
+	·		1 day		25/2/24		4					
		ing pit and receiving pit	45 days	26/2/24	10/4/24	0%	-					
	Trenchless works a		45 days	11/4/24	25/5/24	0%	-					
7	Manhole / Chambe		21 days	26/5/24	15/6/24	0%	-			📥		
.8	Backfilling and com	paction	14 days	16/6/24	29/6/24	0%	1				1	
.9	Reinstatement		2 days	30/6/24	1/7/24	0%				1		
0 Mainla	aying by open trench i	method (RW04)	617 days	24/10/22	1/7/24	0%		-				
21 RW	/04 : DN450 DI Pipe		617 days	24/10/22	1/7/24	0%						
22	Ma Sik Road CH1400 to	o CH1700 (300m) (XP ID: 1301142, 1301146, 1301149)	381 days	24/10/22	8/11/23	0%	1		-			
3	CH1420 to CH1450		34 days	24/10/22	26/11/22	0%	1	—				
1	TTA establishme		1 day	24/10/22	24/10/22	0%	1					
		ccavation and disposal	2 days	25/10/22	26/10/22	0%	1					
		laying sheetpile and disposal	7 days	27/10/22	2/11/22	0%	-					
							1					
	Treatment of be	uuing	2 days	3/11/22	4/11/22	0%						
	Т											
		Task Inactive Task		Manu	al Summary Rollup		External Milestone	♦	Manual Progress			
ect: 3WSD2	0 Programme	Split Inactive Milestone	♦	Manu	al Summary		Deadline	•				
gramme Re	ev. 27	Milestone • Inactive Summary		Start-	only	С	Critical		-			
to 31 Marc	ch 2024)	Summary Manual Task		Finish		3	Critical Split					
		Project Summary Duration-only			nal Tasks		Progress		_			
		Pulation-only		LAICI	im 1 myyy		1 10g1033					

D Ta	ask Name				Duration	Start	Finish	% Complete	2022 Q3 Q4 Q1 Q2	Q3 Q4	2023 Q1 0	Q2 Q3 Q4 Q		2025 Q4 Q1 Q	2 Q3 Q4	2026 Q1 Q
1228	Pipe laying D.I.				7 days	5/11/22	11/11/22	0%	<u>u</u> 3 u4 u1 u2	. Q3 Q4	QI C	<u>uz us u4 u</u>	1 Q2 Q5	Q4 Q1 Q	2 Q3 Q4	<u> </u>
1229		eral fill and compaction	1		14 days	12/11/22	25/11/22	0%								
1230	Reinstatement				1 day	26/11/22	26/11/22	0%		K						
1231	CH1450 to CH148				34 days	27/11/22	30/12/22	0%		-						
1232	TTA establishm				1 day	27/11/22	27/11/22	0%								
1233		excavation and disposa	al		2 days	28/11/22	29/11/22	0%								
1234		, laying sheetpile and			7 days	30/11/22	6/12/22	0%								
1235	Treatment of b		•		2 days	7/12/22	8/12/22	0%		H						
1236	Pipe laying D.I.				7 days	9/12/22	15/12/22	0%			K					
1237		eral fill and compaction	1		14 days	16/12/22	29/12/22	0%								
1238	Reinstatement				1 day	30/12/22	30/12/22	0%			+					
1239	CH910 to CH960 (34 days	31/12/22	2/2/23	0%			-					
1240	TTA establishm	•			1 day	31/12/22	31/12/22	0%								
1241		excavation and disposa	al		2 days	1/1/23	2/1/23	0%			+					
1242		, laying sheetpile and			7 days	3/1/23	9/1/23	0%			*					
1243	Treatment of b		r		2 days	10/1/23	11/1/23	0%			*					
1244	Pipe laying D.I.				7 days	12/1/23	18/1/23	0%			*					
1245		eral fill and compaction	า		14 days	19/1/23	1/2/23	0%								
1246	Reinstatement				1 day	2/2/23	2/2/23	0%								
1247	CH1490 to 1700 (2				270 days	3/2/23	30/10/23	0%			<u> </u>					
1248	Construction of va	·			381 days	24/10/22	8/11/23	0%								
1249			ID: 1301142, 1301146,	1301149)	546 days	5/12/22	2/6/24	0%		,			—			
1250	CH1920 to CH195		, 1211110)	- 1	30 days	5/12/22	3/1/23	0%			-					
1251	TTA establishm				1 day	5/12/22	5/12/22	0%		H						
1252		excavation and disposa	al		2 days	6/12/22	7/12/22	0%								
1253		, laying sheetpile and			7 days	8/12/22	14/12/22	0%								
1254	Treatment of b		•		2 days	15/12/22	16/12/22	0%								
1255	Pipe laying D.I.				3 days	17/12/22	19/12/22	0%			*					
1256	· · · ·	eral fill and compaction	1		14 days	20/12/22	2/1/23	0%								
1257	Reinstatement				1 day	3/1/23	3/1/23	0%			+					
1258	CH1950 to CH199				29 days	4/1/23	1/2/23	0%			-					
1259	TTA establishm				1 day	4/1/23	4/1/23	0%			+					
1260		excavation and disposa	al		1 day	5/1/23	5/1/23	0%			+					
1261		, laying sheetpile and			7 days	6/1/23	12/1/23	0%			+					
1262	Treatment of b		•		2 days	13/1/23	14/1/23	0%			+					
1263	Pipe laying D.I.				3 days	15/1/23	17/1/23	0%			*					
1264		eral fill and compaction	n		14 days	18/1/23	31/1/23	0%								
1265	Reinstatement				1 day	1/2/23	1/2/23	0%			+					
1266	CH1990 to CH202				37 days	2/2/23	10/3/23	0%			-					
1267	TTA establishm	•			1 day	2/2/23	2/2/23	0%			+					
1268		excavation and disposa	al		2 days	3/2/23	4/2/23	0%			+					
1269		, laying sheetpile and			14 days	5/2/23	18/2/23	0%								
1270	Treatment of b		•		2 days	19/2/23	20/2/23	0%								
1271	Pipe laying D.I.				3 days	21/2/23	23/2/23	0%			*					
1272		eral fill and compaction	1		14 days	24/2/23	9/3/23	0%								
1273	Reinstatement				1 day	10/3/23	10/3/23	0%								
1274	CH1790 to 2180 (450 days	11/3/23	2/6/24	0%			<u> </u>					
1275			ID: 1301142, 1301146,	1301149)	450 days	24/10/22	16/1/24	0%								
		Tools		Inactive Test			anol Cumara D - 11		External MC1	^		Manual December				
Droject	3WSDOO Draavamma	Task		Inactive Task			nual Summary Rollup		External Milestone	•		Manual Progress				
	3WSD20 Programme	Split			•		nual Summary		■ Deadline	+						
_	nme Rev. 27	Milestone	•	Inactive Summary			t-only	E	Critical							
(up to a	31 March 2024)	Summary		Manual Task			sh-only	3	Critical Split							
		Project Summary		Duration-only		Exte	ernal Tasks		Progress							

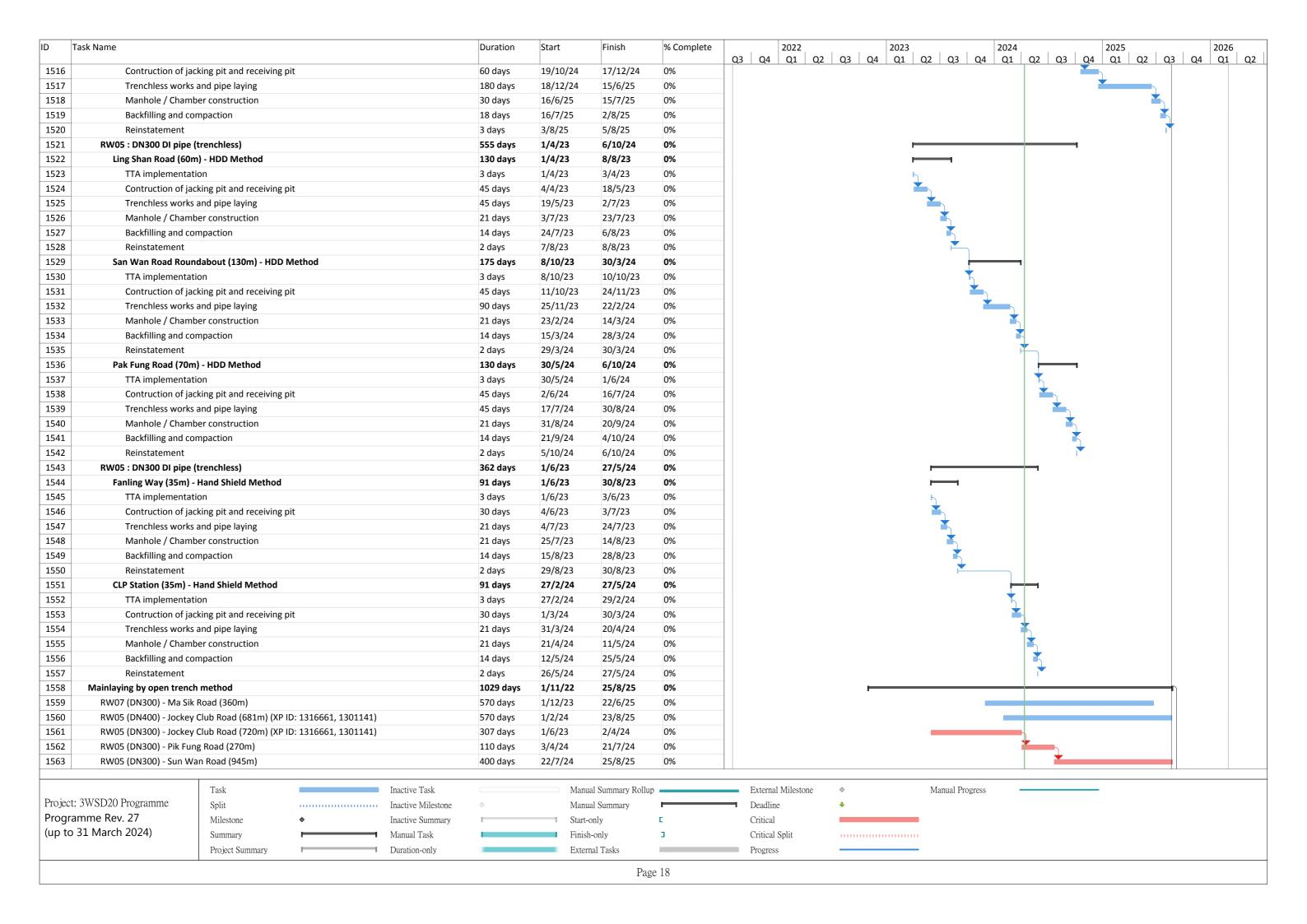
Task Nan	ne				Duration	Start	Finish	% Complete	Q3 Q4 Q1 Q2	1 1 1		25 Q1
1276	CH2210 to CH224	0 (30m)			30 days	24/10/2	2 22/11/22	0%	20 Q. QI QI	H	<u> </u>	 <u>, , , , , , , , , , , , , , , , , , , </u>
277	TTA establishn	nent			1 day	24/10/2	2 24/10/22	0%		Ь		
278	Hard material	excavation and disposa	al		2 days	25/10/2	2 26/10/22	0%		5		
279	Soil excavation	, laying sheetpile and	disposal		7 days	27/10/2	2 2/11/22	0%		*		
280	Treatment of b	pedding			2 days	3/11/22	4/11/22	0%		<u> </u>		
281	Pipe laying D.I.	•			3 days	5/11/22	7/11/22	0%		<u> </u>		
.282	Backfilling gen	eral fill and compaction	n		14 days	8/11/22	21/11/22	0%				
.283	Reinstatement	t			1 day	22/11/2	2 22/11/22	0%		*		
1284	CH2240 to CH227	'0 (30m)			30 days	23/11/2	2 22/12/22	0%	-	 1		
1285	TTA establishn				1 day	23/11/2		0%		#		
1286	Hard material	excavation and disposa	al		2 days	24/11/2		0%		*		
1287		n , laying sheetpile and			7 days	26/11/2		0%	-			
1288	Treatment of I		•		2 days	3/12/22		0%		H		
1289	Pipe laying D.I.				3 days	5/12/22		0%		<u></u>		
290		eral fill and compaction	n		14 days	8/12/22		0%	1	*		
1291	Reinstatement				1 day	22/12/2		0%	-		7	
.292	CH2270 to CH240				390 days	23/12/2		0%	-			
1293			PID: 1301142, 1301146,	1301149)	360 days	3/1/23	28/12/23	0%	-			
1294		n) (XP ID: 1309070, 13:		,	547 days	2/1/23	1/7/24	0%	-	-		
1295	CH450 to CH480 (- ·· - /		22 days	2/1/23	23/1/23	0%	-		•	
1296	TTA establishn	•			1 day	2/1/23	2/1/23	0%	-	·		
1297		excavation and dispose	al		1 day	3/1/23	3/1/23	0%	-			
1298		, laying sheetpile and			3 days	4/1/23	6/1/23	0%				
1299	Treatment of b		шэрози		1 day	7/1/23	7/1/23	0%			\	
1300	Pipe laying D.I.				1 day	8/1/23	8/1/23	0%	-		 	
1301		· eral fill and compaction	n		14 days	9/1/23	22/1/23	0%	-		 	
1302	Reinstatement		••		1 day	23/1/23		0%	-	•	_	
1303	CH480 to CH510 (22 days	24/1/23		0%				
1304	TTA establishn	•			1 day	24/1/23		0%			<u></u>	
1305		excavation and dispose	al		1 day	25/1/23		0%	-			
1306		·							-		\(\)	
		n , laying sheetpile and	υιομυσαι		3 days	26/1/23		0%	-		\	
1307 1308	Treatment of b				1 day 1 day	29/1/23 30/1/23		0%	-		}	
			n						-		\	
1309		eral fill and compaction	11		14 days	31/1/23		0%	-		-	
1310	Reinstatement				1 day	14/2/23		0%	-		1	
1311	CH510 to CH540 (22 days	15/2/23		0%	-		7	
1312	TTA establishn				1 day	15/2/23		0%	-		\	
1313		excavation and disposa			1 day	16/2/23		0%			<u></u>	
1314		n , laying sheetpile and	aisposai		3 days	17/2/23		0%	-		5	
1315	Treatment of b				1 day	20/2/23		0%	-		5	
1316	Pipe laying D.I.				1 day	21/2/23		0%	-		<u> </u>	
1317		eral fill and compaction	n		14 days	22/2/23		0%			-	
1318	Reinstatement				1 day	8/3/23	8/3/23	0%			5	
1319	CH540 to CH570 (22 days	9/3/23	30/3/23	0%			<u> </u>	
1320	TTA establishn		_		1 day	9/3/23	9/3/23	0%			5	
1321		excavation and disposa			1 day	10/3/23		0%			5	
1322		, laying sheetpile and	disposal		3 days	11/3/23		0%			5	
.323	Treatment of I	pedding			1 day	14/3/23	14/3/23	0%			,	
		Task		Inactive Task		N	Manual Summary Rollup		External Milestone	♦	Manual Progress	
Project: 3WSD	20 Programme	Split		Inactive Milestone	♦		Manual Summary		Deadline	•		
Programme F	Rev. 27	Milestone	♦	Inactive Summary			Start-only	Е	Critical			
up to 31 Ma		Summary		Manual Task			Finish-only	3	Critical Split			
-	-	Project Summary		Duration-only			External Tasks		Progress			


Task Name					Duration	Start	Finish	% Complete	2022 2023 2024 2025 202 Q3 Q4 Q1 Q2 Q3 Q4 Q1 Q1 Q3 Q4 Q1 Q1 Q3 Q4 Q1 Q1 Q3 Q4 Q1 Q1 Q1 Q1 Q1 Q1 Q1
324	Pipe laying D.I.				1 day	15/3/23	15/3/23	0%	2 2 4 4 4 4 4 4 4 4 4 4 4 4 4 4 4 4 4 4
25	Backfilling genera	fill and compaction	ı		14 days	16/3/23	29/3/23	0%	
26	Reinstatement				1 day	30/3/23	30/3/23	0%	
327 CF	H570 to CH610 (30)	n)			22 days	31/3/23	21/4/23	0%	
328	TTA establishmen	t			1 day	31/3/23	31/3/23	0%	
329	Hard material exc	avation and disposa	al		1 day	1/4/23	1/4/23	0%	
		ying sheetpile and			3 days	2/4/23	4/4/23	0%	
	Treatment of bed		•		1 day	5/4/23	5/4/23	0%	
	Pipe laying D.I.				1 day	6/4/23	6/4/23	0%	
		I fill and compaction	1		14 days	7/4/23	20/4/23	0%	
	Reinstatement				1 day	21/4/23	21/4/23	0%	
	H610 to CH640 (30)	n)			22 days	22/4/23	13/5/23	0%	
	TTA establishmen				1 day	22/4/23	22/4/23	0%	
		c avation and disposa	al .		1 day	23/4/23	23/4/23	0%	
		aying sheetpile and			3 days	24/4/23	26/4/23	0%	
		· · · · · · · · · · · · · · · · · ·	uisposai						
	Treatment of bed	unig			1 day	27/4/23	27/4/23	0%	
	Pipe laying D.I.	I fill and serve	•		1 day	28/4/23	28/4/23	0%	
		fill and compaction	1		14 days	29/4/23	12/5/23	0%	
	Reinstatement				1 day	13/5/23	13/5/23	0%	
	1640 to CH670 (30)				22 days	14/5/23	4/6/23	0%	"
	TTA establishmen				1 day	14/5/23	14/5/23	0%	
		avation and disposa			1 day	15/5/23	15/5/23	0%	
		ying sheetpile and	disposal		3 days	16/5/23	18/5/23	0%	
	Treatment of bed	ding			1 day	19/5/23	19/5/23	0%	
	Pipe laying D.I.				1 day	20/5/23	20/5/23	0%	
		fill and compaction	1		14 days	21/5/23	3/6/23	0%	
	Reinstatement				1 day	4/6/23	4/6/23	0%	_
351 CH	1670 to CH710 (30)	n)			23 days	5/6/23	27/6/23	0%	
352	TTA establishmen	t			1 day	5/6/23	5/6/23	0%	
353	Hard material exc	avation and disposa	al		2 days	6/6/23	7/6/23	0%	
354	Soil excavation , la	ying sheetpile and	disposal		3 days	8/6/23	10/6/23	0%	The state of the s
355	Treatment of bed	ding			1 day	11/6/23	11/6/23	0%	The state of the s
1356	Pipe laying D.I.				1 day	12/6/23	12/6/23	0%	↑
357	Backfilling genera	fill and compaction	ı		14 days	13/6/23	26/6/23	0%	
.358	Reinstatement				1 day	27/6/23	27/6/23	0%	
359 Re	emaining Section o	Tin Ping Road (128	7m)		370 days	28/6/23	1/7/24	0%	
360 Sha T	au Kok Road (869r	1)			609 days	1/11/22	1/7/24	0%	
	H3580 to CH3550 (30m)			23 days	1/3/23	23/3/23	0%	H
	TTA establishmen				1 day	1/3/23	1/3/23	0%	
		avation and disposa	al		1 day	2/3/23	2/3/23	0%	
		ying sheetpile and			3 days	3/3/23	5/3/23	0%	
	Treatment of bed	· - ·	•		1 day	6/3/23	6/3/23	0%	
	Pipe laying D.I.				2 days	7/3/23	8/3/23	0%	
		fill and compaction	1		14 days	9/3/23	22/3/23	0%	
	Reinstatement				1 day	23/3/23	23/3/23	0%	
	13550 to CH3520 (30m)			22 days	24/3/23		0%	↑
	TTA establishmen				1 day	24/3/23		0%	
		avation and disposa	al		1 day	25/3/23		0%	
J, 1	riara material ext	avacion and disposa	41		± uay	23/3/23	23/3/23	070	
		Task		Inactive Task		1.//	Ianual Summary Rollup		External Milestone Manual Progress
roject: 3WSD20 Pro		Split							
rogramme Rev. 2	_				~		Ianual Summary		Deadline
up to 31 March 20		Milestone	▼	Inactive Summary			tart-only		Critical California Ca
ip to or ivial(II 2)		Summary		Manual Task			inish-only	1	Critical Split
		Project Summary	1	Duration-only		E	xternal Tasks		Progress

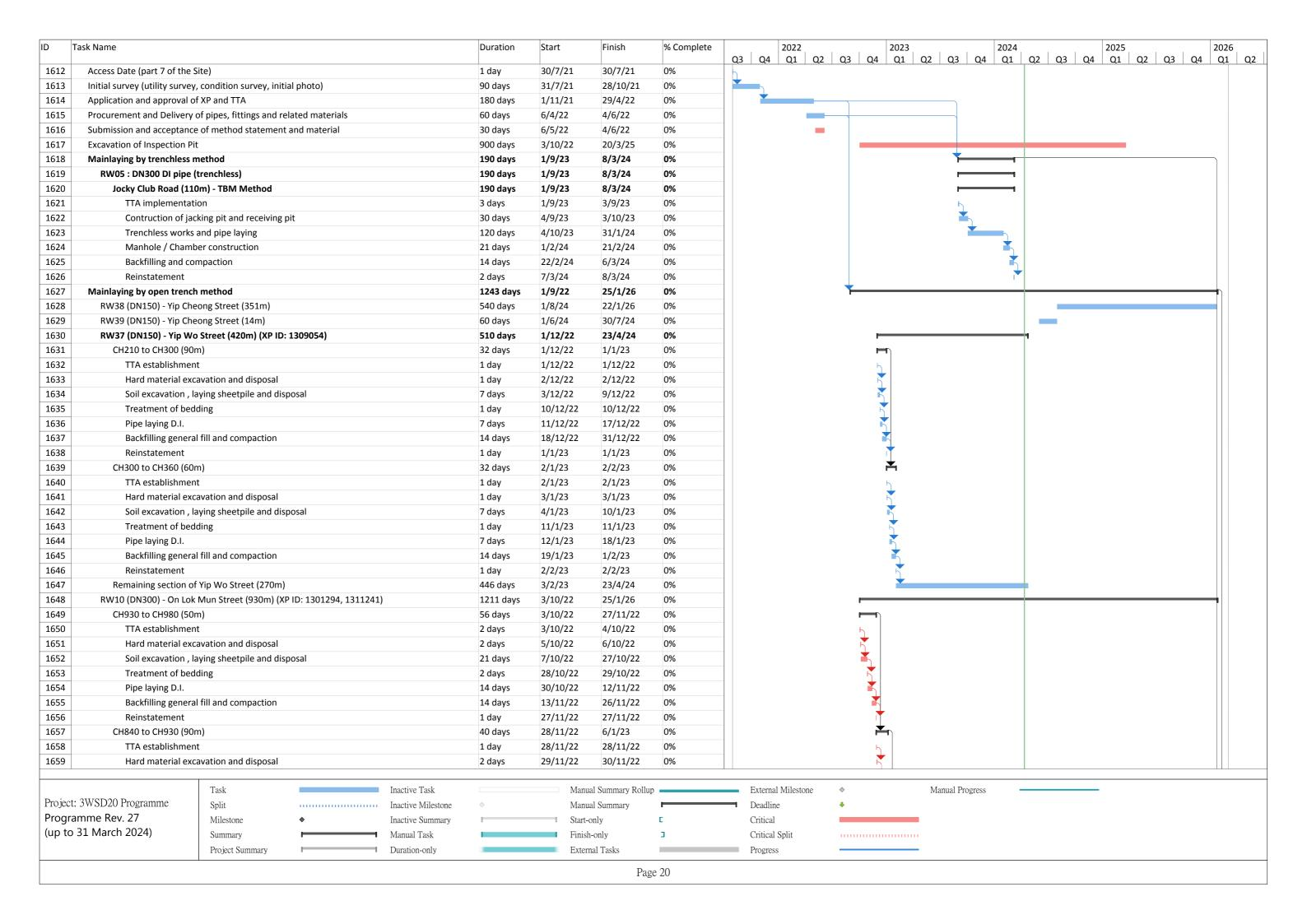
D Task	Name				Duration	Start	Finish	% Complete	Q3 Q4 Q1 Q2	2 Q3 Q4	2023 Q1 Q2	Q3 Q4 Q1		2025 Q1 Q2 Q3
1372	Soil excavation	, laying sheetpile and	disposal		3 days	26/3/23	28/3/23	0%	<u>α</u> υ α+ α1 α	<u> </u>	QI QZ	<u>us u4 u1</u>	<u> </u>	<u>uı uz us </u>
1373	Treatment of b		-		1 day	29/3/23	29/3/23	0%			*			
1374	Pipe laying D.I.				1 day	30/3/23	30/3/23	0%			<u></u>			
1375		eral fill and compaction	n		14 days	31/3/23	13/4/23	0%			*			
1376	Reinstatement				1 day	14/4/23	14/4/23	0%			<u></u>			
1377	CH3520 to CH349				22 days	15/4/23	6/5/23	0%			H			
1378	TTA establishm				1 day	15/4/23	15/4/23	0%			<u></u>			
1379	Hard material	excavation and disposa	al		1 day	16/4/23	16/4/23	0%			<u></u>			
1380		, laying sheetpile and			3 days	17/4/23	19/4/23	0%			<u> </u>			
1381	Treatment of b				1 day	20/4/23	20/4/23	0%			<u> </u>			
1382	Pipe laying D.I.				1 day	21/4/23	21/4/23	0%			<u> </u>			
1383		eral fill and compaction	n		14 days	22/4/23	5/5/23	0%			*			
1384	Reinstatement				1 day	6/5/23	6/5/23	0%			<u> </u>			
1385	Remaining Section	n of Sha Tau Kok Road			422 days	7/5/23	1/7/24	0%			<u> </u>			
1386		ation with Contract ND			90 days	1/11/22	29/1/23	0%						
1387	CH2600 to CH280		· ·		22 days	30/1/23	20/2/23	0%			H			
1388	TTA establishm				1 day	30/1/23	30/1/23	0%			+			
1389		excavation and disposa	al		1 day	31/1/23	31/1/23	0%			+			
1390		, laying sheetpile and			3 days	1/2/23	3/2/23	0%						
1391	Treatment of b		•		1 day	4/2/23	4/2/23	0%						
1392	Pipe laying D.I.				1 day	5/2/23	5/2/23	0%			+			
1393		eral fill and compaction	n		14 days	6/2/23	19/2/23	0%						
1394	Reinstatement				1 day	20/2/23	20/2/23	0%			+			
	Overall testing				21 days	2/7/24	22/7/24	0%						
1396	Swabbing				7 days	2/7/24	8/7/24	0%						
1397	CCTV				7 days	9/7/24	15/7/24	0%						
1398	Hydrostatic pressure tes	t			7 days	16/7/24	22/7/24	0%						
	Pipe connection and compl				7 days	23/7/24	29/7/24	0%					<u> </u>	
	Planned completion for sec				0 days	29/7/24	29/7/24	0%					29 Jul '24	
1401	Joinpiction for 3cc				- 30,5		//							
	tion 6 - Water main laying	works in part 5 of the	Site		1280 days	30/7/21	29/1/25	0%						-
	Access Date (part 5 of the S		·-		1 day	30/7/21	30/7/21	0%						
	nitial survey (utility survey		ial photo)		90 days	31/7/21	28/10/21	0%	+					
	Application and approval o		F 1		167 days	1/10/21	16/3/22	0%						
	Procurement and Delivery		elated materials		30 days	30/5/22	28/6/22	0%						
	Submission and acceptance				30 days	29/6/22	28/7/22	0%						
	Excavation of Inspection Pi				800 days	3/10/22	10/12/24	0%		_				_
	Mainlaying by trenchless n				154 days	1/8/24	1/1/25	0%						
1410	RW06 : DN300 DI pipe (154 days	1/8/24	1/1/25	0%						
1411	Jocky Club Road (100				154 days	1/8/24	1/1/25	0%						
1412	TTA implementati				3 days	1/8/24	3/8/24	0%						
1413	·	king pit and receiving _l	nit		45 days	4/8/24	17/9/24	0%					<u> </u>	
1414	Trenchless works		pric .		60 days	18/9/24	16/11/24	0%						
1415	Manhole / Chamb				21 days	17/11/24	7/12/24	0%						
1416	Backfilling and co				21 days	8/12/24	28/12/24	0%					-	
1417	Reinstatement	прасцоп			4 days	29/12/24	1/1/25	0%						
	Contractor's Design and Co	netruction of distrib	tion mains		218 days	16/5/22	19/12/22	0%	_				'	
1418	Submission and accepta							0%						
1412	Submission and accepta	nce of detailed design	μισμοσαι		180 days	16/5/22	11/11/22	U/0						
		Task		Inactive Task		Manu	ıal Summary Rollup		External Milestone	♦	Ma	nual Progress		
	VSD20 Programme	Split		Inactive Milestone	♦	Manu	ial Summary		■ Deadline	+				
Programn	ne Rev. 27	Milestone	♦	Inactive Summary		Start-	only	С	Critical					
_	March 2024)	Summary		Manual Task		Finis	h-only	3	Critical Split					
(up to 31	Waren 202 1)													



ID Task Name					Duration	Start	Finish	% Complete	Q3 Q4 Q1 Q	2 03 04 0	023 01 02 03	04 0
1468 Fu	u Hing Street (75m	- TBM Method			130 days	1/5/24	7/9/24	0%		. ,> ,,		
1469	TTA implementat	ion			3 days	1/5/24	3/5/24	0%				
1470	Contruction of jac	king pit and receiving	pit		45 days	4/5/24	17/6/24	0%				
1471	Trenchless works	and pipe laying			45 days	18/6/24	1/8/24	0%]			
1472	Manhole / Chaml	per construction			21 days	2/8/24	22/8/24	0%	1			
1473	Backfilling and co	mpaction			14 days	23/8/24	5/9/24	0%	1			
1474	Reinstatement				2 days	6/9/24	7/9/24	0%	1			
1475 L u	uen Sum Road (70r	n) - TBM Method			130 days	7/11/24	16/3/25	0%	1			
1476	TTA implementat				3 days	7/11/24	9/11/24	0%	1			
1477		cking pit and receiving	pit		45 days	10/11/24	24/12/24	0%	1			
1478	Trenchless works				45 days	25/12/24	7/2/25	0%	1			
1479	Manhole / Chaml				21 days	8/2/25	28/2/25	0%	1			
1480	Backfilling and co				14 days	1/3/25	14/3/25	0%	1			
1481	Reinstatement				2 days	15/3/25	16/3/25	0%	1			
	05 : DN300 DI pipe	(trenchless)			175 days	1/9/23	22/2/24	0%	1			
	//a Sik Road (180m)	•			175 days	1/9/23	22/2/24	0%	1			
1484	TTA implementat				3 days	1/9/23	3/9/23	0%	1			
1485	•	cking pit and receiving	pit		45 days	4/9/23	18/10/23	0%	1			—
1486	Trenchless works		•		90 days	19/10/23	16/1/24	0%	1			
1487	Manhole / Chaml				21 days	17/1/24	6/2/24	0%	1			
1488	Backfilling and co				14 days	7/2/24	20/2/24	0%	-			-
1489	Reinstatement				2 days	21/2/24	22/2/24	0%	-			
	08 : DN400 DI pipe	(trenchless)			336 days	1/6/23	1/5/24	0%	-			
	Vo Muk Road (60m				124 days	1/6/23	2/10/23	0%	1			¬ ¯
1492	TTA implementat				3 days	1/6/23	3/6/23	0%	1		k	•
1493		cking pit and receiving	nit		42 days	4/6/23	15/7/23	0%	-			
1494	Trenchless works		Pr.		42 days	16/7/23	26/8/23	0%	-			
1494	Manhole / Chaml					27/8/23	16/9/23	0%	-			
1495					21 days				-			-
1496	Backfilling and co	וווףמננוטוו			14 days	17/9/23	30/9/23	0%	-			
	Reinstatement) TRM Mathad			2 days	1/10/23	2/10/23	0%	-			
	Vo Tai Street (100m				152 days	2/12/23	1/5/24	0%	-			—
1499	TTA implementat		mi+		3 days	2/12/23	4/12/23	0%	-			
1500		cking pit and receiving	pιι		42 days	5/12/23	15/1/24	0%	-			
1501	Trenchless works				70 days	16/1/24	25/3/24	0%	-			
1502	Manhole / Chaml				21 days	26/3/24	15/4/24	0%	-			
1503	Backfilling and co	mpaction			14 days	16/4/24	29/4/24	0%	-			
1504	Reinstatement				2 days	30/4/24	1/5/24	0%	-			
	09 : DN450 DI pipe				858 days	1/4/23	5/8/25	0%	-			
		5m) - TBM Method			245 days	1/4/23	1/12/23	0%				
1507	TTA implementat				3 days	1/4/23	3/4/23	0%			_	
1508		cking pit and receiving	pit		45 days	4/4/23	18/5/23	0%	1			
1509	Trenchless works				160 days	19/5/23	25/10/23	0%				
1510	Manhole / Chaml				21 days	26/10/23	15/11/23	0%				<u></u>
1511	Backfilling and co	mpaction			14 days	16/11/23	29/11/23	0%	_			
1512	Reinstatement				2 days	30/11/23	1/12/23	0%				
		ptance of method stat	ement by MTRC		560 days	1/4/23	11/10/24	0%				
1514 N	/ITRC (315m) - TBM	Method			298 days	12/10/24	5/8/25	0%				
1515	TTA implementat	ion			7 days	12/10/24	18/10/24	0%				
		Task		Inactive Task		Mar	nual Summary Rollup		External Milestone	♦	Manual F	Progress
Project: 3WSD20	Programme	Split			♦		nual Summary		Deadline	•		
Programme Rev	_	Milestone	•	Inactive Summary			t-only	С	Critical			
(up to 31 March		Summary		Manual Task			sh-only	3	Critical Split			
•	-	Project Summary		Duration-only			ernal Tasks		Progress			
		1 Toject Summary		Durauon-omy		Lill	AIIMI IMMA					








Task Nar	ne				Duration	Start	Finish	% Complete		2023 2 Q3 Q4 Q1	Q2 Q3 Q4 Q		2025 Q1 Q2 Q3 Q4 Q
660	Soil excavation , la	ying sheetpile and dis	posal		7 days	1/12/22	7/12/22	0%	25 27 21 22	, <u>45 47 41 </u>	<u> </u>		<u> </u>
51	Treatment of bed	ding			1 day	8/12/22	8/12/22	0%		<u> </u>			
52	Pipe laying D.I.				14 days	9/12/22	22/12/22	0%		*			
63	Backfilling genera	fill and compaction			14 days	23/12/2	22 5/1/23	0%					
64	Reinstatement				1 day	6/1/23	6/1/23	0%		<u> </u>			
665	CH800 to CH840 (40r	n)			33 days	7/1/23	8/2/23	0%		_			
566	TTA establishmen	t			1 day	7/1/23	7/1/23	0%		Ь			
567	Hard material exc	avation and disposal			2 days	8/1/23	9/1/23	0%		*			
568		ying sheetpile and dis	posal		7 days	10/1/23		0%	_	*			
569	Treatment of bed				1 day	17/1/23		0%	-				
670	Pipe laying D.I.				7 days	18/1/23		0%	-	<u></u>			
671		fill and compaction			14 days	25/1/23		0%	-				
672	Reinstatement				1 day	8/2/23	8/2/23	0%					
673	CH980 to CH1000 (20	lm)			30 days	9/2/23	10/3/23	0%					
674	TTA establishmen				2 days	9/2/23	10/2/23	0%	-	<u>.</u> '			
675		avation and disposal			2 days	11/2/23		0%	-	}			
575 576		lying sheetpile and dis	nosal		7 days	13/2/23		0%	-				
677	Treatment of bed		posai		2 days	20/2/23		0%	-	-			
678	Pipe laying D.I.	ung			2 days	22/2/23		0%	-				
679		fill and compaction			2 days 14 days	24/2/23		0%	-)			
680	Reinstatement	ווו מווע בטוווףמבנוטו				10/3/23		0%	-				
	CH830 to CH860 (30r	n)			1 day 37 days	11/3/23		0%	-	<u>\</u>			
681											1		
682	TTA establishmen				2 days	11/3/23		0%					
683		avation and disposal			2 days	13/3/23		0%	-	5	•		
684		ying sheetpile and dis	posai		14 days	15/3/23		0%	-	⊪			
685	Treatment of bed	aing			2 days	29/3/23		0%	-	H			
686	Pipe laying D.I.	en :			2 days	31/3/23		0%	-	H			
687		fill and compaction			14 days	2/4/23	15/4/23	0%	-	1	1		
688	Reinstatement	,			1 day	16/4/23		0%			1		
689	CH800 to CH830 (30r				26 days	17/4/23		0%			Ť		
690	TTA establishmen				1 day	17/4/23		0%			<u>\</u>		
691		avation and disposal			1 day	18/4/23		0%			5		
.692		ying sheetpile and dis	posal		7 days	19/4/23		0%			5		
693	Treatment of bed	ding			1 day	26/4/23		0%			Δ		
694	Pipe laying D.I.				1 day	27/4/23		0%			$\mathbf{\Sigma}$		
695	Backfilling genera	fill and compaction			14 days	28/4/23		0%					
696	Reinstatement				1 day	12/5/23	12/5/23	0%			T		
697	CH110 to CH140 (30r	n)			26 days	13/5/23	7/6/23	0%			*		
698	TTA establishmen	t			1 day	13/5/23	13/5/23	0%			5		
699	Hard material exc	avation and disposal			1 day	14/5/23	14/5/23	0%			 		
700	Soil excavation , la	ying sheetpile and dis	posal		7 days	15/5/23	3 21/5/23	0%	1		*		
701	Treatment of bed				1 day	22/5/23		0%	-		 		
702	Pipe laying D.I.				1 day	23/5/23		0%			 		
703		fill and compaction			14 days	24/5/23		0%	1				
704	Reinstatement	<u> </u>			1 day	7/6/23	7/6/23	0%	1		†		
705	CH080 to CH110 (30r	n)			37 days	8/6/23	14/7/23	0%	1		<u> </u>		
706	TTA establishmen				2 days	8/6/23	9/6/23	0%	1		h		
707		avation and disposal			2 days	10/6/23		0%	-				
1							'		1		1 1	1	
		Task		Inactive Task		N	Manual Summary Rollup		External Milestone	♦	Manual Progress		
	20 Programme	Split		Inactive Milestone	♦	N	Manual Summary		Deadline	+			
rogramme l		Milestone	♦	Inactive Summary			Start-only	Е	Critical		•		
ıp to 31 Ma	rch 2024)	Summary		Manual Task		I	Finish-only	3	Critical Split		i e		
		Project Summary		Duration-only		I	External Tasks		Progress		_		

Task	Name				Duration	Start	Finish	% Complete	Q3 Q4 Q1 Q2	Q3 Q4 Q1	02 03 04	2024 Q1 Q2 Q	2025 3 Q4 Q1 Q2	Q3 Q4
1708	Soil excavation , I	aying sheetpile and disp	oosal		14 days	12/6/23	25/6/23	0%				<u> </u>	- , 4. , 41 , 42	, ~~ , ~~ ,
709	Treatment of bed	ding			2 days	26/6/23	27/6/23	0%			5			
710	Pipe laying D.I.				2 days	28/6/23	29/6/23	0%			<u> </u>			
711	Backfilling genera	I fill and compaction			14 days	30/6/23	13/7/23	0%			X			
712	Reinstatement				1 day	14/7/23	14/7/23	0%			*			
713	Remaining Section o	f On Lok Mun Street (84	10m)		926 days	15/7/23	25/1/26	0%			*			
.714	RW35 (DN150) - On Chu	uen Street (720m) (XP II	D: 1301294, 1311241)		992 days	1/9/22	19/5/25	0%		-				
715	CH590 to CH610 (30	m)			26 days	1/9/22	26/9/22	0%	-	П				
.716	TTA establishmer				1 day	1/9/22	1/9/22	0%		Ь				
717	Hard material exc	cavation and disposal			1 day	2/9/22	2/9/22	0%		*				
1718		aying sheetpile and disp	oosal		7 days	3/9/22	9/9/22	0%		*				
719	Treatment of bed	· · · · · · · · · · · · · · · · · · ·			1 day	10/9/22		0%		K				
.720	Pipe laying D.I.				1 day	11/9/22		0%						
721		I fill and compaction			14 days	12/9/22		0%						
.722	Reinstatement	,			1 day	26/9/22		0%	1	 				
723	CH560 to CH590 (30	m)			26 days	27/9/22		0%	1	+				
724	TTA establishmer				1 day	27/9/22		0%	1	+				
.725		cavation and disposal			1 day	28/9/22		0%	1					
726		aying sheetpile and disp	oosal		7 days	29/9/22		0%	-					
.727	Treatment of bed				1 days	6/10/22		0%		7				
.728	Pipe laying D.I.	ω۵			1 day	7/10/22		0%	-	}				
729		Il fill and compaction			14 days	8/10/22		0%	-	}				
1730	Reinstatement	ii iiii aiiu coiiipactioii			14 days	22/10/2		0%	-					
1730	CH530 to CH560 (30	m)			50 days	23/10/2		0%						
										\Box				
1732 1733	TTA establishmer				1 day	23/10/2		0%	-	>				
		cavation and disposal	accal		2 days	24/10/2				-				
1734		aying sheetpile and disp	JOSäl		14 days	26/10/2		0%	-					
1735	Treatment of bed	aing			2 days	9/11/22		0%	-	5				
1736	Pipe laying D.I.	1.60			2 days	11/11/2		0%	-	5				
1737		I fill and compaction			28 days	13/11/2		0%	-					
1738	Reinstatement				1 day	11/12/2		0%	_	, j				
L739	CH500 to CH530 (30				26 days	12/12/2		0%		<u> </u>				
1740	TTA establishmer				1 day	12/12/2		0%		5				
L741		cavation and disposal			1 day	13/12/2		0%		5				
L742		aying sheetpile and disp	oosal		7 days	14/12/2		0%		5				
L743	Treatment of bed	ding			1 day	21/12/2		0%		$\mathbf{\underline{\zeta}}$				
1744	Pipe laying D.I.				1 day	22/12/2		0%		$\mathbf{\underline{\zeta}}$				
1745	Backfilling genera	I fill and compaction			14 days	23/12/2		0%		<u> </u>				
L746	Reinstatement				1 day	6/1/23	6/1/23	0%		5				
L747	CH230 to CH260 (30	·			26 days	7/1/23	1/2/23	0%		—				
L748	TTA establishmer	nt			1 day	7/1/23	7/1/23	0%		5				
749	Hard material exc	cavation and disposal			1 day	8/1/23	8/1/23	0%		5				
1750	Soil excavation , I	aying sheetpile and disp	oosal		7 days	9/1/23	15/1/23	0%		<u> </u>				
1751	Treatment of bed	ding			1 day	16/1/23	16/1/23	0%		<u> </u>				
1752	Pipe laying D.I.				1 day	17/1/23	17/1/23	0%		<u></u>				
1753		I fill and compaction			14 days	18/1/23		0%	1	*				
L754	Reinstatement				1 day	1/2/23	1/2/23	0%	1	 				
1755	CH200 to CH230 (30	m)			26 days	2/2/23	27/2/23	0%	1	-				
	•						1	1	1 1	l I		'		
		Task		Inactive Task		N	Manual Summary Rollup		External Milestone	♦	Manual Progress			
Project: 3V	VSD20 Programme	Split			♦		Manual Summary		Deadline	+	_			
	ne Rev. 27	Milestone	♦	Inactive Summary			tart-only	С	Critical					
-	March 2024)	Summary		Manual Task			inish-only	3	Critical Split					
•	,	Project Summary		Duration-only			External Tasks		Progress					





SITE OVERVIEW PHOTO IN THE REPORTING PERIOD



Construction of Water Tank and associated pipeline

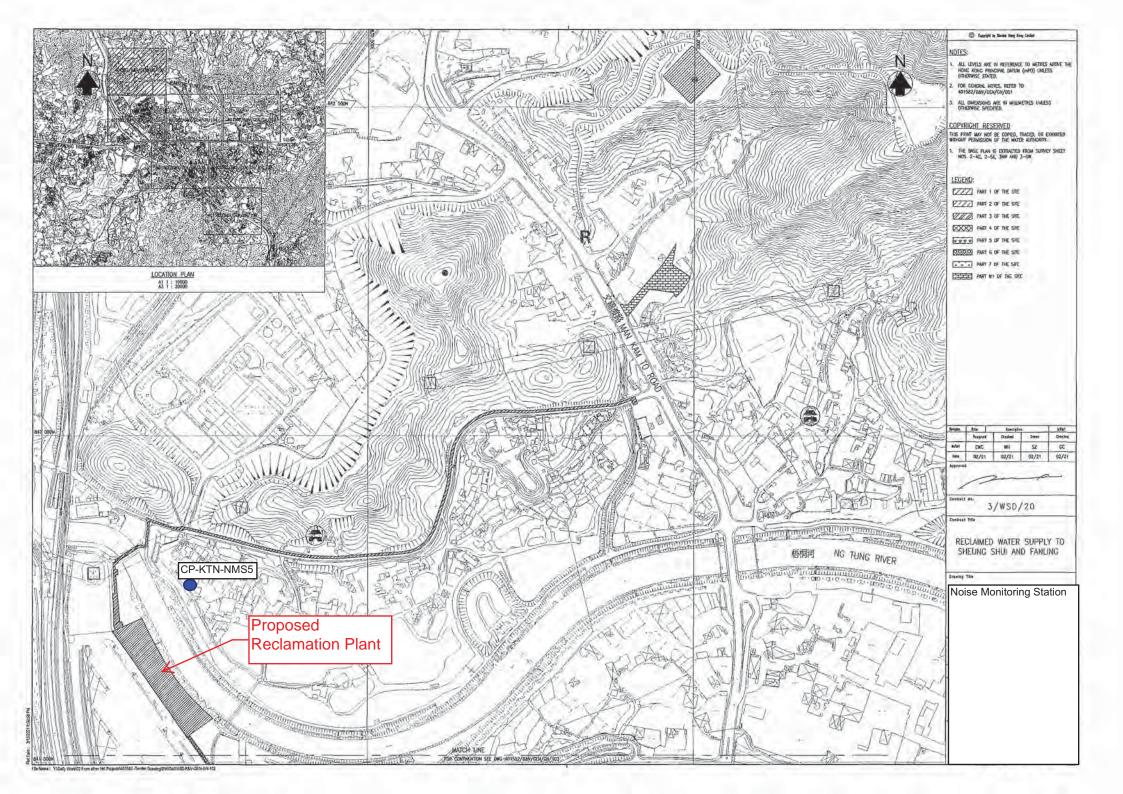


Fitting of Water Meter Room



Appendix D

Location of Designated Noise Monitoring Station CP-KTN-NMS5





Appendix E

Valid Calibration Certificates of Monitoring Equipment



Sun Creation Engineering Limited

Calibration & Testing Laboratory

Certificate of Calibration 校正證書

Certificate No.: C236947

證書編號

Date of Receipt / 收件日期: 23 November 2023

ITEM TESTED / 送檢項目 (Job No. / 序引編號: IC23-2369)

Description / 儀器名稱

Sound Level Meter (EQ015)

Manufacturer / 製造商

Rion

Model No. / 型號 Serial No./編號

NL-52 00142581

Supplied By / 委託者

Action-United Environmental Services and Consulting

Unit A, 20/F., Gold King Industrial Building, 35-41 Tai Lin Pai Road, Kwai Chung, N.T.

TEST CONDITIONS / 測試條件

Temperature / 溫度

 $(23 \pm 2)^{\circ}$ C

Relative Humidity / 相對濕度 :

 $(50 \pm 25)\%$

Line Voltage / 電壓

TEST SPECIFICATIONS / 測試規範

Calibration check

DATE OF TEST / 測試日期

3 December 2023

TEST RESULTS / 測試結果

The results apply to the particular unit-under-test only.

The results do not exceed specified limits.

These limits refer to manufacturer's published tolerances as requested by the customer.

The results are detailed in the subsequent page(s).

The test equipment used for calibration are traceable to National Standards via:

- The Government of The Hong Kong Special Administrative Region Standard & Calibration Laboratory

Tested By 測試

H T Wong

Assistant Engineer

Certified By 核證

K C Lee Engineer Date of Issue

4 December 2023

簽發日期

The test equipment used for calibration is traceable to the National Standards as specified in this certificate. This certificate shall not be reproduced except in full, without the prior written approval of this laboratory



Sun Creation Engineering Limited

Calibration & Testing Laboratory

Certificate of Calibration 校正證書

Certificate No.: C236947

證書編號

The unit-under-test (UUT) was allowed to stabilize in the laboratory for over 12 hours, and switched on to 1. warm up for over 10 minutes before the commencement of the test.

2. Self-calibration was performed before the test.

3. The results presented are the mean of 3 measurements at each calibration point.

4. Test equipment:

Equipment ID

Description

Certificate No.

CL280

40 MHz Arbitrary Waveform Generator

C230306

CL281

Multifunction Acoustic Calibrator

CDK2302738

5. Test procedure: MA101N.

6. Results:

6.1 Sound Pressure Level

Reference Sound Pressure Level 6.1.1

	UUT	Setting		Applied	d Value	UUT	IEC 61672
Range	Function	Frequency	Time	Level	Freq.	Reading	Class 1 Limit
(dB)		Weighting	Weighting	(dB)	(kHz)	(dB)	(dB)
30 - 130	LA	A	Fast	94.00	1	93.9	± 1.1

6.1.2 Linearity

	UU	Γ Setting		Applie	d Value	UUT
Range	Function	Frequency	Time	Level	Freq.	Reading
(dB)		Weighting	Weighting	(dB)	(kHz)	(dB)
30 - 130	L_{A}	A	Fast	94.00	1	93.9 (Ref.)
				104.00	2	103.9
				114.00		113.9

IEC 61672 Class 1 Limit : \pm 0.6 dB per 10 dB step and \pm 1.1 dB for overall different.

6.2 Time Weighting

	UU'	Γ Setting		Applie	d Value	UUT	IEC 61672
Rang	Function	Frequency	Time	Level	Freq.	Reading	Class 1 Limit
(dB)		Weighting	Weighting	(dB)	(kHz)	(dB)	(dB)
30 - 13	0 L _A	A	Fast	94.00	1	93.9	Ref.
			Slow		-	93.9	± 0.3

Tel/電話: (852) 2927 2606

The test equipment used for calibration is traceable to the National Standards as specified in this certificate. This certificate shall not be reproduced except in full, without the prior written approval of this laboratory

本證書所載校正用之測試器材均可溯源至國際標準。局部複印本證書需先獲本實驗所書面批准。



Sun Creation Engineering Limited

Calibration & Testing Laboratory

Certificate of Calibration 校正證書

Certificate No.:

C236947

證書編號

6.3 Frequency Weighting

6.3.1 A-Weighting

Weighting		Setting	3	Appl	ied Value	UUT	IEC 61672
Range	Function	Frequency	Time	Level	Freq.	Reading	Class 1 Limit
(dB)		Weighting	Weighting	(dB)		(dB)	(dB)
30 - 130	L_{A}	A	Fast	94.00	63 Hz	67.8	-26.2 ± 1.5
					125 Hz	77.8	-16.1 ± 1.5
			_		250 Hz	85.4	-8.6 ± 1.4
					500 Hz	90.8	-3.2 ± 1.4
					1 kHz	93.9	Ref.
					2 kHz	94.8	$+1.2 \pm 1.6$
					4 kHz	94.4	$+1.0 \pm 1.6$
					8 kHz	92.7	-1.1 (+2.1; -3.1)
	=				16 kHz	86.9	-6.6 (+3.5 ; -17.0)

6.3.2 C-Weighting

	UUT	Setting		Appli	ed Value	UUT	IEC 61672		
Range	Function	Frequency	Time	Level	Freq.	Reading	Class 1 Limit		
(dB)		Weighting	Weighting	(dB)		(dB)	(dB)		
30 - 130	L_{C}	С	Fast	94.00	63 Hz	93.2	-0.8 ± 1.5		
					125 Hz	93.9	-0.2 ± 1.5		
					250 Hz	94.0	0.0 ± 1.4		
					500 Hz	94.0	0.0 ± 1.4		
					1 kHz	93.9	Ref.		
					2 kHz	93.4	-0.2 ± 1.6		
					4 kHz	92.6	-0.8 ± 1.6		
					8 kHz	90.8	-3.0 (+2.1; -3.1)		
					16 kHz	85.0	-8.5 (+3.5 ; -17.0)		

Website/網址: www.suncreation.com

The test equipment used for calibration is traceable to the National Standards as specified in this certificate. This certificate shall not be reproduced except in full, without the prior written approval of this laboratory.

本證書所載校正用之測試器材均可溯源至國際標準。局部複印本證書需先獲本實驗所書面批准。



Sun Creation Engineering Limited

Calibration & Testing Laboratory

Certificate of Calibration 校正證書

Certificate No.:

C236947

證書編號

Remarks: - UUT Microphone Model No.: UC-59 & S/N: 22275

- Mfr's Limit: IEC 61672 Class 1

- Uncertainties of Applied Value: 94 dB : 63 Hz - 125 Hz $\pm 0.35 \text{ dB}$

> 250 Hz - 500 Hz : \pm 0.30 dB 1 kHz $: \pm 0.20 \text{ dB}$ 2 kHz - 4 kHz $: \pm 0.35 \text{ dB}$ 8 kHz $: \pm 0.45 \text{ dB}$ 16 kHz $: \pm 0.70 \text{ dB}$

104 dB: 1 kHz $: \pm 0.10 \text{ dB (Ref. 94 dB)}$ 114 dB: 1 kHz $: \pm 0.10 \text{ dB (Ref. 94 dB)}$

- The uncertainties are for a confidence probability of not less than 95 %.

Note:

Only the original copy or the laboratory's certified true copy is valid.

The values given in this Certificate only relate to the values measured at the time of the test and any uncertainties quoted will not include allowance for the equipment long term drift, variations with environment changes, vibration and shock during transportation, overloading, mis-handling, or the capability of any other laboratory to repeat the measurement. Sun Creation Engineering Limited shall not be liable for any loss or damage resulting from the use of the equipment.

The test equipment used for calibration is traceable to the National Standards as specified in this certificate. This certificate shall not be reproduced except in full, without the prior written approval of this laboratory



Sun Creation Engineering Limited

Calibration & Testing Laboratory

Certificate of Calibration 校正證書

Certificate No.:

C236944

證書編號

ITEM TESTED / 送檢項目 (Job No. / 序引編號: IC23-2369)

Date of Receipt / 收件日期: 23 November 2023

Description / 儀器名稱

Sound Calibrator (EQ083)

Manufacturer / 製造商

Rion

Model No. / 型號 Serial No. / 編號

NC-74

Supplied By / 委託者

34246492 Action-United Environmental Services and Consulting

Unit A, 20/F., Gold King Industrial Building, 35-41 Tai Lin Pai Road, Kwai Chung, N.T.

TEST CONDITIONS / 測試條件

Temperature / 溫度

 $(23 \pm 2)^{\circ}$ C

Relative Humidity / 相對濕度 :

 $(50 \pm 25)\%$

Line Voltage / 電壓

TEST SPECIFICATIONS / 測試規範

Calibration check

DATE OF TEST / 測試日期

3 December 2023

TEST RESULTS / 測試結果

The results apply to the particular unit-under-test only.

The results do not exceed specified limits.

These limits refer to manufacturer's published tolerances as requested by the customer.

The results are detailed in the subsequent page(s).

The test equipment used for calibration are traceable to National Standards via:

- The Government of The Hong Kong Special Administrative Region Standard & Calibration Laboratory
- Hottinger Brüel & Kjær Calibration Laboratory, Denmark
- Agilent Technologies / Keysight Technologies

- Fluke Everett Service Center, USA

Tested By 測試

H T Wong Assistant Engineer

Certified By 核證

Engineer

Date of Issue 簽發日期

4 December 2023

The test equipment used for calibration is traceable to the National Standards as specified in this certificate. This certificate shall not be reproduced except in full, without the prior written approval of this laborato



Sun Creation Engineering Limited

Calibration & Testing Laboratory

Certificate of Calibration 校正證書

Certificate No.:

C236944

證書編號

1. The unit-under-test (UUT) was allowed to stabilize in the laboratory for over 12 hours before the commencement of the test.

2. The results presented are the mean of 3 measurements at each calibration point.

3. Test equipment:

Equipment ID

CL130 CL281

Universal Counter

Description

Multifunction Acoustic Calibrator

TST150A Measuring Amplifier Certificate No.

C233799

CDK2302738 C221750

4. Test procedure: MA100N.

5. Results:

Sound Level Accuracy 5.1

~ ~ ~ ~ ~ ~ ~ ~ ~ ~ ~ ~ ~ ~ ~ ~ ~ ~ ~ ~			
UUT	Measured Value	Mfr's Limit	Uncertainty of Measured Value
Nominal Value	(dB)	(dB)	(dB)
94 dB, 1 kHz	94.05	± 0.3	± 0.20

5.2 Frequency Accuracy

UUT Nominal Value	Measured Value	Mfr's	Uncertainty of Measured Value
(kHz)	(kHz)	Limit	(Hz)
. 1	1.002	1 kHz ± 1 %	± 1

Remark: The uncertainties are for a confidence probability of not less than 95 %.

Only the original copy or the laboratory's certified true copy is valid.

The values given in this Certificate only relate to the values measured at the time of the test and any uncertainties quoted will not include allowance for the equipment long term drift, variations with environment changes, vibration and shock during transportation, overloading, mis-handling, or the capability of any other laboratory to repeat the measurement. Sun Creation Engineering Limited shall not be liable for any loss or damage resulting from the use of the equipment.

The test equipment used for calibration is traceable to the National Standards as specified in this certificate. This certificate shall not be reproduced except in full, without the prior written approval of this laborator

WSD Contract No.: 3/WSD/20 Reclaimed Water Supply to Sheung Shui and Fanling Monthly Environmental Monitoring & Audit Report (No.30) – May 2024



Appendix F

Monitoring Schedule of the Reporting Month and Coming Month



The Reporting Monitoring Schedule (May 2024)

	Date	Noise Monitoring	Ecology Monitoring
		(Leq30min)	(Water Bird)
Tue	30-Apr-24		√(High Tide)
Wed	1-May-24		
Thu	2-May-24		45
Fri	3-May-24	✓	√ (Low Tide)
Sat	4-May-24		
Sun	5-May-24		
Mon	6-May-24		
Tue	7-May-24	✓	
Wed	8-May-24		√ (Low Tide)
Thu	9-May-24		√ (High Tide)
Fri	10-May-24		
Sat	11-May-24		
Sun	12-May-24		
Mon	13-May-24		
Tue	14-May-24		
Wed	15-May-24		
Thu	16-May-24		√ (High Tide)
Fri	17-May-24		✓ (Low Tide)
Sat	18-May-24	✓	
Sun	19-May-24		
Mon	20-May-24		
Tue	21-May-24		
Wed	22-May-24		√ (Low Tide)
Thu	23-May-24		√ (High Tide)
Fri	24-May-24		
Sat	25-May-24	✓	
Sun	26-May-24		
Mon	27-May-24		
Tue	28-May-24		
Wed	29-May-24		
Thu	30-May-24	✓	√(High Tide)
Fri	31-May-24		✓(Low Tide)
1 11	31-1v1ay-24		(Eon Tiue)

✓	Monitoring Day
	Sunday or Public Holiday



The Coming Month Monitoring Schedule (June 2024)

	Date	Noise Monitoring (Leq30min)	Ecology Monitoring (Water Bird)
Sat	1-Jun-24	` .	,
Sun	2-Jun-24		
Mon	3-Jun-24		✓
Tue	4-Jun-24		
Wed	5-Jun-24	✓	
Thu	6-Jun-24		
Fri	7-Jun-24		
Sat	8-Jun-24		
Sun	9-Jun-24		
Mon	10-Jun-24		
Tue	11-Jun-24		
Wed	12-Jun-24		
Thu	13-Jun-24		
Fri	14-Jun-24		
Sat	15-Jun-24	✓	✓
Sun	16-Jun-24		
Mon	17-Jun-24	✓	
Tue	18-Jun-24		
Wed	19-Jun-24		
Thu	20-Jun-24		
Fri	21-Jun-24		✓
Sat	22-Jun-24		
Sun	23-Jun-24		
Mon	24-Jun-24		
Tue	25-Jun-24		
Wed	26-Jun-24		
Thu	27-Jun-24		✓
Fri	28-Jun-24	✓	
Sat	29-Jun-24		
Sun	30-Jun-24		

Note:

Ecology monitoring dates are tentative and are subject to change

✓	Monitoring Day
	Sunday or Public Holiday



Appendix G

Database of Monitoring Result

WSD Contract No.: 3/WSD/20 Reclaimed Water Supply to Sheung Shui and Fanling Monthly Environmental Monitoring & Audit Report (No.30)— May 2024



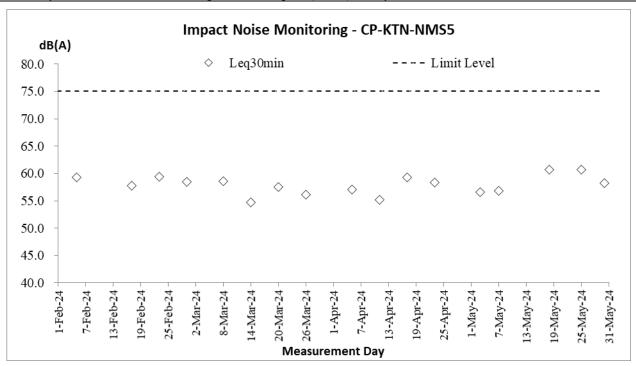
Daytime No	Daytime Noise Measurement Results (dB) at CP-KTN-NMS5																				
Gu	Stort	1st Leq (5min)		2nd Leq (5min)			3rd Leq (5min)			4th Leq (5min)			5th Leq (5min)			6th Leq (5min)			Lag20min	Corrected	
Date	Start Time	Leq,	L10,	L90,	Leq,	L10,	L90,	Leq,	L10,	L90,	Leq,	L10,	L90,	Leq,	L10,	L90,	Leq,	L10,	L90,	Leq30min, dB(A)	Leq30min
	Time	dB(A)	dB(A)	dB(A)	dB(A)	dB(A)	dB(A)	dB(A)	dB(A)	dB(A)	dB(A)	dB(A)	dB(A)	dB(A)	dB(A)	dB(A)	dB(A)	dB(A)	dB(A)	ub(A)	dB(A)
3-May-24	11:16	58.8	60.5	54.6	57.8	59.9	54.3	57.0	59.4	53.7	55.0	56.7	53.0	53.9	55.4	52.1	54.5	57.1	52.8	56.5	59.5
7-May-24	9:30	62.4	57.9	51.6	52.3	53.8	51.0	53.1	54.3	51.0	53.1	54.4	51.6	53.5	54.8	51.5	55.0	55.5	51.4	56.8	59.8
18-May-24	9:00	60.3	63.5	56.0	60.8	64.0	55.5	59.7	62.5	55.0	61.6	65.5	56.5	60.9	64.5	56.0	60.4	64.0	55.5	60.7	63.7
25-May-24	9:15	60.4	63.1	58.8	58.2	60.5	55.0	61.9	64.7	59.3	62.3	65.0	59.9	60.8	64.2	59.1	59.6	62.5	56.7	60.7	63.7
30-May-24	13:05	58.2	61.8	51.1	57.6	60.3	50.4	59.6	62.2	52.0	57.3	60.7	51.3	58.6	62.0	52.2	57.4	60.4	52.6	58.2	61.2



Appendix H

Graphical Plots for Monitoring Result







Appendix I

Monthly Summary Waste Flow Table

Contract No.: 3/WSD/20

Contact Name: Reclaimed Water Supply to Sheung Shui and Fanling

Monthly Summary Waste Flow Table for <u>2024</u>

		Actual Quanti	ties of Inert C&D	Materials Generate	ed Monthly		Act	rual Quantities of Co	&D Wastes G	enerated Mo	nthly
Month	Total Quantity Generated	Hard Rock and Large Broken Concrete	Reused in the Contract	Reused in other Projects	Disposed as Public Fill	Imported Fill	Metals	Paper/ cardboard packaging	Plastics (see Note 3)	Chemical Waste	Others, e.g. general refuse
	(in '000m ³)	(in '000m ³)	(in '000m ³)	(in '000m ³)	(in '000m ³)	(in '000m ³)	(in '000 kg)	(in '000kg)	(in '000kg)	(in '000kg)	(in '000m ³)
Jan	0.259	0	0	0	0.259	0	0	0	0	0	0.008
Feb	0.177	0	0	0	0.177	0	0	0	0	0	0.003
Mar	0.485	0	0	0	0.485	0	0	0	0	0	0.007
Apr	0.179	0	0	0	0.179	0	0	0	0	0	0.004
May	0.346	0	0	0	0.346	0	0	0	0	0	0.006
June											
July											
Aug											
Sept											
Oct											
Nov											
Dec											
Total	1.447	0	0	0	1.447	0	0	0	0	0	0.026

Data updated as of 31 May 2024

	Forecast of Total Quantities of C&D Materials to be Generated from the Contract*									
Total Quantity Generated	Hard Rock and Large Broken Concrete	Reused in the Contract	Reused in other Projects	Disposed as Public Fill	Imported Fill	Metals	Paper/ cardboard packaging	Plastics (see Note 3)	Chemical Waste	Others, e.g. general refuse
(in '000m ³)	(in '000m ³)	(in '000m ³)	(in '000m ³)	(in '000m ³)	(in '000m ³)	(in '000 kg)	(in '000kg)	(in '000kg)	(in '000kg)	(in '000m ³)
25.472	5.386	0	0	25.472	0	0	0	0	0	0.3885

Notes:

- (1) The waste flow table shall also include C&D materials that are specified in the Contract to be imported for use at the Site.
- (2) Plastics refer to plastic bottles/containers, plastic sheets/foam from packaging material.
- (3) The quantities of C&D material indicated in the half-yearly status report should be in tonnes. If the project offices do not have information on the densities of the material for the time being, they could initially adopt the following conversion factors for reporting purpose: insitu densities of rock and soil to be 2.5 tonnes/m3 and 2.0 tonnes/m3 respectively; and densities of imported rock and soil to be 2.0 tonnes/m3 and 1.8 tonnes/m3 respectively.
- (4) Boken concrete and bitumen = 2.4 tonnes/m3
- (5) Conversion to 1000m3 for general refuse is weight in 1000kg multiply by 0.002



Appendix J

Implementation Schedule for Environmental Mitigation Measures (ISEMM)

EIA Ref.	EM&A Log Ref	Recommended Mitigation Measures	Objectives of the Recommended Measures & Main Concerns to address	Who to implement the Measures?	Location of the measures	When to implement the Measures?	What requirements or standards for the measures to achieve?
		n Measures (Applicable to ALL Project Components, including DPs and Non-D	Ps)				
S3.8	D1	Mitigation measures in form of regular watering under a good site practice should be adopted. Watering once per hour on exposed worksites and haul road is proposed to achieve dust removal efficiency of 92.1%. While the above watering frequencies are to be followed, the extent of watering may vary depending on actual site conditions but should be sufficient to maintain an equivalent intensity of no less than 1.7 L/m2 to achieve the respective dust removal efficiencies.	Minimize dust impact at the nearby sensitive receivers	Contractor	All construction sites	Construction phase	APCO To control the dust impact to meet HKAQO and TM-EIAO
S3.8	D2	The Contractor shall follow the procedures and requirements given in the Air Pollution Control (Construction Dust) Regulation.	Minimize dust impact at the nearby sensitive receivers	Contractor	All construction sites	Construction phase	APCO To control the dust impact to meet HKAQO and TM-EIAO
\$3.8	D3	 Following dust suppression measures should also be incorporated by the Contractor to control the dust nuisance throughout the construction phase: Any excavated or stockpile of dusty material should be covered entirely by impervious sheeting or sprayed with water to maintain the entire surface wet and then removed or backfilled or reinstated where practicable within 24 hours of the excavation or unloading; Any dusty materials remaining after a stockpile is removed should be wetted with water and cleared from the surface of roads; A stockpile of dusty material should not be extend beyond the pedestrian barriers, fencing or traffic cones; The load of dusty materials on a vehicle leaving a construction site should be covered entirely by impervious sheeting to ensure that the dusty materials do not leak from the vehicle; Where practicable, vehicle washing facilities with high pressure water jet should be provided at every discernible or designated vehicle exit point. The area where vehicle washing takes place and the road section between the washing facilities and the exit point should be paved with concrete, bituminous materials or hard cores; When there are open excavation and reinstatement works, hoarding of not less than 2.4m high should be provided as far as practicable along the site boundary with provision for public crossing. Good site practice shall also be adopted by the Contractor to ensure the conditions of the hoardings are properly maintained throughout the construction period; 	Minimize dust impact at the nearby sensitive receivers	Contractor	All construction sites	Construction phase	APCO To control the dust impact to meet HKAQO and TM-EIAO

EIA Ref.	EM&A Log Ref	Recommended Mitigation Measures	Objectives of the Recommended Measures & Main Concerns to address	Who to implement the Measures?	Location of the measures	When to implement the Measures?	What requirements or standards for the measures to achieve?
		 The portion of any road leading only to construction site that is within 30m of a vehicle entrance or exit should be kept clear of dusty materials; Surfaces where any pneumatic or power-driven drilling, cutting, polishing or other mechanical breaking operation takes place should be sprayed with water or a dust suppression chemical continuously; Any area that involves demolition activities should be sprayed with water or a dust suppression chemical immediately prior to, during and immediately after the activities so as to maintain the entire surface wet; Where a scaffolding is erected around the perimeter of a building under construction, effective dust screens, sheeting or netting should be provided to enclose the scaffolding from the ground floor level of the building, or a canopy should be provided from the first floor level up to the highest level of the scaffolding; Any skip hoist for material transport should be totally enclosed by impervious sheeting; and 					
Material	1 (0	• Every stock of more than 20 bags of cement or dry pulverized fuel ash (PFA) should be covered entirely by impervious sheeting or placed in an area sheltered on the top and the 3 sides.					
		struction Phase)	Control ocastavstiss	Contractor	LAII	Construction	Annoy E TM FIAO
S4.9	N1	 Implement the following good site management practices: only well-maintained plant should be operated on-site and plant should be serviced regularly during the construction programme; machines and plant (such as trucks, cranes) that may be in intermittent use should be shut down between work periods or should be throttled down to a minimum; plant known to emit noise strongly in one direction, where possible, be orientated so that the noise is directed away from nearby NSRs; silencers or mufflers on construction equipment should be properly fitted and maintained during the construction works; mobile plant should be sited as far away from NSRs as possible and practicable; and material stockpiles, mobile container site office and other structures should be effectively utilised, where practicable, to screen noise from on-site construction activities. 	Control construction airborne noise	Contractor	All construction sites	Construction phase	Annex 5, TM-EIAO
S4.9	N2	Install temporary site hoarding (approx. 2.4m high) located on the site boundaries between noisy construction activities and NSRs. The conditions of the hoardings shall be properly maintained throughout the construction period.	Reduce the construction noise levels at low-level	Contractor	All construction sites	Construction phase	Annex 5, TM-EIAO

EIA Ref.	EM&A Log Ref	Recommended Mitigation Measures	Objectives of the Recommended Measures & Main Concerns to address zone of NSRs	Who to implement the Measures?	Location of the measures	When to implement the Measures?	What requirements or standards for the measures to achieve?
			through partial screening.				
S4.9	N3	Install movable noise barriers, full enclosure and acoustic mat, screen the noisy plants including air compressor and generator.	Screen the noisy plant items to be used at all construction sites	Contractor	All construction sites	Construction phase	Annex 5, TM-EIAO
S4.9	N4	Use of "Quiet" Plant and Working Methods	Reduce the noise levels of plant items	Contractor	All construction sites	Construction phase	Annex 5, TM-EIAO
S4.9	N5	Sequencing operation of construction plants where practicable.	Operate sequentially within the same work site to reduce the construction airborne noise	Contractor	All construction sites	Construction phase	Annex 5, TM-EIAO
Water C	Quality Impa	nct (Construction Phase)	•	•		•	
\$5.7	W1	Construction Runoff In accordance with the Practice Note for Professional Persons on Construction Site Drainage, Environmental Protection Department, 1994 (ProPECC PN 1/94), construction phase mitigation measures should be provided and the Storm Water Pollution Control Plan is given below. Storm Water Pollution Control Plan • At the start of site establishment, perimeter cut-off drains to direct off-site water around the site should be constructed with internal drainage works and erosion and sedimentation control facilities implemented. Channels (both temporary and permanent drainage pipes and culverts), earth bunds or sand bag barriers should be provided on site to direct stormwater to silt removal facilities. The design of the temporary on-site drainage system will be undertaken by the Contractor prior to the commencement of construction. • Diversion of natural stormwater should be provided as far as possible. The design of temporary on-site drainage should prevent runoff going through site surface, construction machinery and equipment in order to avoid or minimize polluted runoff. Sedimentation tanks with sufficient capacity, constructed from pre-formed individual cells of approximately 6 to 8m3 capacities, are recommended as a general mitigation measure which can be used for settling surface runoff prior to disposal. The system capacity shall be flexible and able to handle multiple inputs from a variety of sources and suited to applications		Contractor	All construction sites	Construction phase	WPCO, EIAO, TM-EIAO

EIA Ref.	EM&A Log Ref	Recommended Mitigation Measures	Objectives of the Recommended Measures & Main Concerns to address	Who to implement the Measures?	Location of the measures	When to implement the Measures?	What requirements or standards for the measures to achieve?
		 where the influent is pumped. The dikes or embankments for flood protection should be implemented around the boundaries of earthwork areas. Temporary ditches should be provided to facilitate the runoff discharge into an appropriate watercourse, through a silt/sediment trap. The silt/sediment traps should be incorporated in the permanent drainage channels to enhance deposition rates. The design of efficient silt removal facilities should be based on the guidelines in Appendix A1 of ProPECC PN 1/94. The detailed design of the sand/silt traps should be undertaken by the Contractor prior to the commencement of construction. Construction works should be programmed to minimize surface excavation works during the rainy seasons (April to September). All exposed earth areas should be completed and vegetated as soon as possible after earthworks have been completed. If excavation of soil cannot be avoided during the rainy season, or at any time of year when rainstorms are likely, exposed slope surfaces should be covered by tarpaulin or other means. All drainage facilities and erosion and sediment control structures should be regularly inspected and maintained to ensure proper and efficient operation at all times and particularly following rainstorms. Deposited silt and grit should be removed regularly and disposed of by spreading evenly over stable, vegetated areas. Measures should be taken to minimize the ingress of site drainage into excavations. If the excavation of trenches in wet periods is necessary, it should be dug and backfilled in short sections wherever practicable. Water pumped out from trenches or foundation excavations should be discharged into storm drains via silt removal facilities. All open stockpiles of construction materials (for example, aggregates, sand and fill material) of more than 50m3 should be covered with tarpaulin or similar fabric during rainstorms. Measures should be taken to prevent the washing away of construction materials, s					

EIA Ref.	EM&A Log Ref	Recommended Mitigation Measures	Objectives of the Recommended Measures & Main Concerns to address	Who to implement the Measures?	Location of the measures	When to implement the Measures?	What requirements or standards for the measures to achieve?
		 All vehicles and plant should be cleaned before leaving a construction site to ensure no earth, mud, debris and the like is deposited by them on roads. An adequately designed and sited wheel washing facilities should be provided at every construction site exit where practicable. Wash-water should have sand and silt settled out and removed at least on a weekly basis to ensure the continued efficiency of the process. The section of access road leading to, and exiting from, the wheel wash bay to the public road should be paved with sufficient backfall toward the wheel-wash bay to prevent vehicle tracking of soil and silty water to public roads and drains. Oil interceptors should be provided in the drainage system downstream of any oil/fuel pollution sources. The oil interceptors should be emptied and cleaned regularly to prevent the release of oil and grease into the storm water drainage system after accidental spillage. A bypass should be provided for the oil interceptors to prevent flushing during heavy rain. Construction solid waste, debris and rubbish on site should be collected, handled and disposed of properly to avoid water quality impacts. All fuel tanks and storage areas should be provided with locks and sited on sealed areas, within bunds of a capacity equal to 110% of the storage capacity of the largest tank to prevent spilled fuel oils from reaching water sensitive receivers nearby. Regular environmental audit on the construction site should be carried out in order to prevent any malpractices. Notices should be posted at conspicuous locations to remind the workers not to discharge any sewage or wastewater into the meander, wetlands and fish ponds. 					
S5.7	W2	 Sewage from Workforce Portable chemical toilets and sewage holding tanks should be provided for handling the construction sewage generated by the workforce. A licensed Contractor should be employed to provide appropriate and adequate portable toilets and be responsible for appropriate disposal and maintenance. Notices should be posted at conspicuous locations to remind the workers not to discharge any sewage or wastewater into the nearby environment during the construction phase of the Project. Regular environmental audit on the construction site should be conducted in order to provide an effective control of any malpractices and achieve continual improvement of environmental performance on site. It is anticipated that sewage generation during the construction phase of the Project would not cause water quality impact after undertaking all required measures. 	Handling of site sewage	Contractor	All construction sites	Construction phase	WPCO, EIAO, TM-EIAO

EIA Ref.	EM&A Log Ref	Recommended Mitigation Measures	Objectives of the Recommended Measures & Main Concerns to address	Who to implement the Measures?	Location of the measures	When to implement the Measures?	What requirements or standards for the measures to achieve?
Waste I	Managemer	nt (Construction Waste)					
S7.6	WM1	Waste Reduction Measures Waste reduction is best achieved at the planning and design phase, as well as by ensuring the implementation of good site practices. The following recommendations are proposed to achieve reduction: • segregate and store different types of waste in different containers, skip or stockpiles to enhance reuse or recycling of materials and their proper disposal; • proper storage and site practices to minimize the potential for damage and contamination of construction materials; • plan and stock construction materials carefully to minimize amount of waste generated and avoid unnecessary generation of waste; • sort out demolition debris and excavated materials from demolition works to recover reusable/recyclable portions (i.e. soil, broken concrete, metal etc.); and • provide training to workers on the importance of appropriate waste management procedures, including waste reduction, reuse and recycling.	Reduce waste generation	Contractor	All construction sites where practicable	Prior to the commencement of construction	Waste Disposal Ordinance
S7.6	WM2	Prepare Waste Management Plan and submit to the Engineer for approval	Minimize waste generation during construction	Contractor	All construction sites	Construction phase	Waste Disposal Ordinance
S7.6	WM3	Good Site Practice The following good site practices are recommended throughout the construction activities: nomination of an approved personnel, such as a site manager, to be responsible for the implementation of good site practices, arrangements for collection and effective disposal to an appropriate facility, of all wastes generated at the site; training of site personnel in site cleanliness, appropriate waste management procedures and concepts of waste reduction, reuse and recycling; provision of sufficient waste disposal points and regular collection for disposal; appropriate measures to minimize windblown litter and dust during transportation of waste by either covering trucks or by transporting wastes in enclosed containers; regular cleaning and maintenance programme for drainage systems, sumps and oil interceptors;	Minimize waste generation during construction	Contractor	All construction sites	Construction phase	Waste Disposal Ordinance
S7.6	WM4	Storage of Waste The following recommendation should be implemented to minimize the impacts:	Minimize waste from storage impacts	Contractor	All construction	Construction phase	Waste Disposal Ordinance

EIA Ref.	EM&A Log Ref	Recommended Mitigation Measures	Objectives of the Recommended Measures & Main Concerns to address	Who to implement the Measures?	Location of the measures	When to implement the Measures?	What requirements or standards for the measures to achieve?
		 waste such as soil should be handled and stored well to ensure secure containment; stockpiling area should be provided with covers and water spraying system to prevent materials from wind-blown or being washed away; different locations should be designated to stockpile each material to enhance reuse; 			sites		
S7.6	WM5	Collection and Transportation of Waste The following recommendation should minimize the impacts: • remove waste in timely manner; • employ the trucks with cover or enclosed containers for waste transportation; • obtain relevant waste disposal permits from the appropriate authorities; and • disposal of waste should be done at licensed waste disposal facilities.	Minimize waste from storage impacts	Contractor	All construction sites	Construction phase	Waste Disposal Ordinance
S7.6	WM6	Excavated and C&D Material Wherever practicable, C&D materials should be segregated from other wastes to avoid contamination and ensure acceptability at public filling areas or reclamation sites. The following mitigation measures should be implemented in handling the excavated and C&D materials: • maintain temporary stockpiles and reuse excavated fill material for backfilling; • carry out on-site sorting; • deliver surplus artificial hard materials to Tuen Mun Area 38 recycling plant or its successor for recycling into subsequent useful products; • make provisions in the Contract documents to allow and promote the use of recycled aggregates where appropriate; • implement a recording system for the amount of waste generated, recycled and disposed of for checking; Standard formwork should be used as far as practicable in order to minimize the arising of C&D waste. The use of more durable formwork (e.g. metal hoarding) or plastic facing should be encouraged in order to enhance the possibility of recycling. The purchasing of construction materials should be carefully planned in order to avoid over ordering and wastage. Wheel wash facilities have to be provided at the site entrance before the trucks leaving the works area.	Minimize waste impacts from excavated and C&D materials	Contractor	All construction sites	Construction phase	Land (Miscellaneous Provisions) Ordinance Waste Disposal Ordinance ETWB TCW No. 19/2005
S7.6	WM8	Chemical Waste If chemical wastes are produced at the construction site, the Contractors should register with EPD as chemical waste producers. Chemical wastes should be stored in appropriate containers and collected by a licensed chemical waste Contractor. Chemical wastes (e.g. spent lubricant oil) should be recycled at an appropriate facility as far as possible, while the chemical	Control the chemical waste and ensure proper storage, handling and disposal.	Contractor	All construction sites	Construction phase	Waste Disposal (Chemical Waste) General) Regulation Code of Practice on the Packaging, Labelling and

EIA Ref.	EM&A Log Ref	Recommended Mitigation Measures	Objectives of the Recommended Measures & Main Concerns to address	Who to implement the Measures?	Location of the measures	When to implement the Measures?	What requirements or standards for the measures to achieve?
		waste that cannot be recycled should be disposed of at either the Chemical Waste Treatment Centre, or another licensed facility, in accordance with the Waste Disposal (Chemical Waste) (General) Regulation.					Storage of Chemical Waste
S7.6	WM9	General Waste General refuse should be stored in enclosed bins separately from construction and chemical wastes. Recycling bins should also be placed to encourage recycling. Preferably enclosed and covered areas should be provided for general refuse collection and routine cleaning for these areas should also be implemented to keep areas clean. A reputable waste collector should be employed to remove general refuse on a daily basis.	Minimize production of the general refuse and avoid odour, pest and litter impacts	Contractor	All construction sites	Construction phase	Waste Disposal Ordinance
S7.6	WM10	Sewage The WMP should document the locations and number of portable chemical toilets depending on the number of workers, land availability, site condition and activities. Regularly collection by licensed collectors should be arranged to minimize potential environmental impacts.	Minimize production of sewage impacts	Contractor	All construction sites	Construction phase	Waste Disposal Ordinance
S7.6	WM11	Topsoil reuse – Topsoil, where identified, should be stripped and stored for re-use in the construction of the soft landscape works, where practical. This is considered a general measure for good site practice.	Good site practice	Contractor / Project Proponent	Onsite	Construction Phase	ETWB Technical Circular (Works) No.29/2004
Landsc	ape and Vis	sual (Construction)	•		•		
S.12.9 MM3	LV5	Open Space Provision - the principles adopted in the RODP planning ensure that public open space systems are incorporated. All requirements for open space areas stipulated in the planning documents for the formulation of the Preliminary Layout Plan should be adhered to.	Reprovision of open space. Enhance visual amenity of the area and improve the overall landscape character	Government Developer / Detailed Design Consultant / Contractor	Onsite as stipulated in the planning documents for the formulation of the Preliminary Layout Plan		Hong Kong Planning Standards and Guidelines (HKPSG) issued by the Planning Department (As at Aug 2011); Sustainable Building Design Guidelines
S.12.9 MM4	LV6	Tree Protection & Preservation – Exiting trees to be retained within the Project Site should be carefully protected during construction. In particular OVTs will be preserved according to ETWB Technical Circular (Works) No. 29/2004. Detailed Tree Protection Specification shall be provided in the Contract Specification. Under this specification, the Contractor shall be required to submit, for approval, a detailed working method statement for the protection of trees prior to	Protect and Preserve Trees	Government Developer / Detailed Design Consultant / Contractor	Onsite as stipulated in the planning documents for the formulation of	Prior to Construction and Construction Phase	ETWB Technical Circular Works (TCW) No. 29/2004 and 3/2006

EIA Ref.	EM&A Log Ref	Recommended Mitigation Measures	Objectives of the Recommended Measures & Main Concerns to address	Who to implement the Measures?	Location of the measures	When to implement the Measures?	What requirements or standards for the measures to achieve?
		undertaking any works adjacent to all retained trees, including trees in Contractor's works areas. A detailed tree survey will be carried out for the Tree Removal Application (TRA) process which will be carried out at the later detailed design stage of the Project. The detailed tree survey will propose which trees should be retained, transplanted or felled and will include details of tree protection measures for those trees to be retained.			the Preliminary Layout Plan		
S.12.9 MM5	LV7	Tree Transplantation – Trees unavoidably affected by the Project works should be transplanted where practical. Trees should be transplanted straight to their final receptor site and not held in a temporary nursery as far as possible. A detailed Tree Transplanting Specification shall be provided in the Contract Specification, where applicable. Sufficient time for necessary tree root and crown preparation periods shall be allowed in the project programme. A detailed transplanting proposal will be submitted to relevant government departments for approval in accordance with ETWBTC 2/2004 and 3/2006 and final locations of transplanted trees should be agreed prior to commencement of the work. For trees associated with highways e.g. roadside planting along highways, that are unavoidably affected and should be transplanted, HyD HQ/GN/13 'Interim Guidelines for Tree Transplanting Works under Highways Department's Vegetation Maintenance Ambit' should be referred to.		Government Developer / Detailed Design Consultant / Contractor	Onsite where possible. Otherwise consider offsite locations	Prior to Construction, Construction Phase & Maintenance in Operation Phase	ETWB TCW 3/2006 and 2/2004 HyD HQ/GN/13 Interim Guidelines for Tree Transplanting Works under Highways Department's Vegetation Maintenance Ambit
S.12.9 MM7	LV9	Compensatory Planting – Compensatory tree planting for felled trees shall be provided to the satisfaction of relevant Government departments. Required numbers and locations of compensatory trees shall be determined and agreed separately with Government during the Tree Removal Application process under ETWBTC 3/2006. Compensatory planting is proposed at the potential open areas such as open spaces, amenity areas, open areas of the streetscapes, as well as the open areas within development lots. Compensatory planting for shrubs should be considered in suitable locations. Native species such as Melastoma malabathricum, Diospyros vaccinioides, Gardenia jasminoides, Ixora chinensis, Ligustrum sinense, Litsea rotundifolia, Melastoma dodecandrum, Atalantia buxifolia, Rhodomyrtus tomentosa, Rhaphiolepis indica, and Rhododendron simsii are suggested.	Compensate for trees and shrubs lost due to the Project.	Government Developer / Detailed Design Consultant / Contractor	Onsite where possible. Otherwise consider offsite locations	Prior to Construction, Construction Phase & Maintenance in Operation Phase	ETWB TCW 3/2006 and 2/2004
S.12.9 MM9	LV11	Vertical Greening – Planting of climbers to grow up vertical surfaces were appropriate (e.g. building edges, piers).	Soften hard surfaces and	Project Proponent /	On appropriate	Prior to Construction,	ETWB TCW No. 11/2004 – Cyber

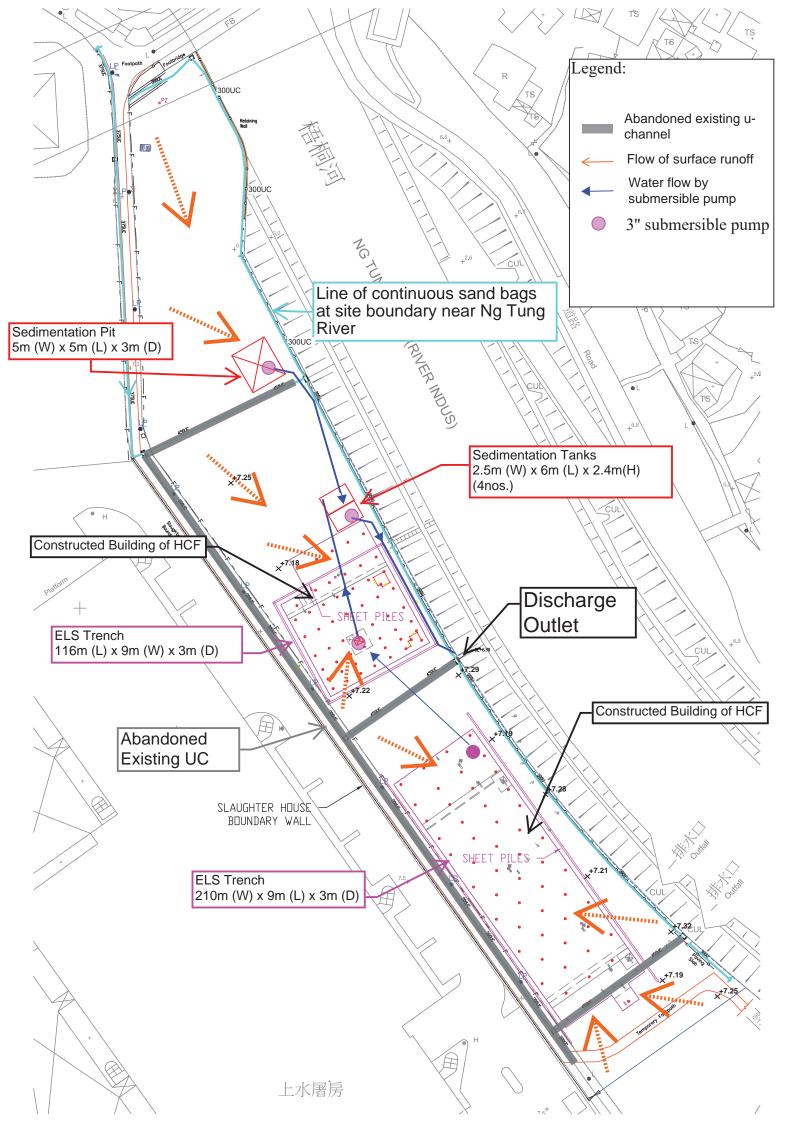
EIA Ref.	EM&A Log Ref	Recommended Mitigation Measures	Objectives of the Recommended Measures & Main Concerns to address	Who to implement the Measures?	Location of the measures	When to implement the Measures?	What requirements or standards for the measures to achieve?
			facilities	Detailed Design Consultant / Contractor / Maintenance Authority	structures	Construction Phase & Maintenance in Operation Phase	Manual for Greening
S.12.9 MM10	LV12	Green Roof – Roof greening where appropriate should be established on proposed buildings as per the guidelines stated. These guidelines provide further details including information regarding structural loading, design, maintenance, etc. considerations as well as providing information on what types of plants might be suitable.	Reduce exposure to untreated concrete surfaces and particularly mitigate visual impact to VSRs at high levels. Provide greening.	Project Proponent / Detailed Design Consultant / Contractor / Maintenance Authority	On appropriate buildings	Prior to Construction, Construction Phase & Maintenance in Operation Phase	CIBSE HK Branch, Technical Guidelines for Green Roof Systems in Hong Kong (2011); ArchSD/Urbis Study on Green Roof Application in HK (2007)
S.12.9 MM11	LV13	Screen Planting – Tall screen/buffer trees and shrubs should be planted. This measure may additionally form part of the compensatory planting.	To screen proposed structures such as roads and buildings. Improve compatibility with the surrounding environment and create a pleasant pedestrian environment	Government / Developer / Detailed Design Consultant / Contractor	Along roads, around suitable built structures, or around VSRs to contain their view out to the NDA Maintenance and create a pleasant Contractor structures	•	ETWBTC 3/2006
S12.9 MM14.5	LV20	Screen Hoarding – Screen hoarding shall be erected along areas of the construction works site boundary where the works site borders publically accessible routes and/or is close to visually sensitive receivers (VSRs). It is proposed that the screening be compatible with the surrounding environment and where possible, nonreflective, recessive colours be used. Any works areas near the ecological sensitive areas should erect 2m high dull green site boundary fence. Details can refer to the ecological impact assessment	To screen undesirable views of the works site.	Contractor	Throughout NDAs	Construction Phase	
S12.9	LV21	(Chapter 13 of the EIA report). Light Control – Construction day and night time lighting should be controlled to	To minimize glare	Government /	Throughout	Construction	

EIA Ref.	EM&A Log Ref	Recommended Mitigation Measures	Objectives of the Recommended Measures & Main Concerns to address	Who to implement the Measures?	Location of the measures	When to implement the Measures?	What requirements or standards for the measures to achieve?
MM14.6		minimize glare impact to adjacent VSRs during the Construction phase.	impact to adjacent	Developer /	NDAs	and Operation	
		Street and night time lighting shall also be controlled to minimize glare impact to adjacent VSRs during the operation phase.	VSRs	Contractor		Phases	
Ecology	(Construc	tion Phase)					
S.13.9	E13	Review design and construction methods for bridges, especially those on the Sheung Yue and tidal Ng Tung Rivers, and adopt measures which minimize impacts on rivers and disturbance and fragmentation impacts on fauna. No construction during ardeid breeding season (1 March to 31 July) along Sheung Yue River north and east of KTN area D1-5 and east of D1-9 and C2-3 and restriction of working hours on new pedestrian bridges over the Sheung Yue River and tidal Ng Tung River to 09.00 to 17.30 during the ardeid breeding season (1 March to 31 July). Provision of alternative foraging habitat along main river channels for large	Minimize impacts on rivers and disturbance and fragmentation impacts on fauna.	Project Proponent / Detailed Design Consultant / Contractor	Along and within the Sheung Yue, Ng Tung and Shek Sheung Rivers	Detailed design and construction phases.	TM-EIAO.
S.13.9	E16	waterbirds. Creation of Green Corridors along the Sheung Yue, Ng Tung and Shek Sheung Rivers, retention and provision of screen plantings where feasible; provision of Open Space areas and development areas along river corridors; Design and erection of 2m high solid dull green site barrier fence between river channel and any active works area along or adjacent to Ng Tung, Sheung Yue and Shek Sheung Rivers. Ng Tung, Sheung Yue and Shek Sheung Rivers screen planting.	Minimize disturbance to waterbirds using Ng Tung, Sheung Yue and Shek Sheung River channels.	Detailed Design Consultant / Contractor	Ng Tung, Sheung Yue and Shek Sheung Rivers	Detailed design and construction phases.	TM-EIAO.
S.13.9	E19	Use opaque, non-transparent, non-reflective noise barriers for all construction sites. Unnecessary lighting should be avoided.	Minimize mortality impacts on birds.	Contractor	All construction sites	Construction phase.	TM-EIAO.



Appendix K

As-built Drawing of Site Temporary Drainage





Appendix L

Waterbirds Survey Report for the Reporting Month



WSD Contract No. 3/WSD/20 - Reclaimed Water Supply to Sheung Shui and Fanling - Provision of EM&A (Ecological)

Monitoring

Monthly Report for May 2024 (Issue 1)

Job Ref.: 21/2063/582 AUES-SWHTSE

Date: 5th June 2024



WSD Contract No. 3/WSD/20 - Reclaimed Water Supply to Sheung Shui and Fanling - Provision of EM&A (Ecological) Monitoring

Monthly Report for May 2024

(Issue 1)

June 2024

	Name	Signature
Prepared by:	Nicholas Tam	1K
Reviewed by:	lda Yu	Shagu
Date:	5 th June 2024	

Job Ref.: 21/2063/582 AUES-SWHTSE

CONTENTS

1	Introduction
2	Monitoring Methodology
3	Analytical methodology
4	Results
5	Analysis
6	Observations
7	References
	LIST OF TABLES
Table 1	Ecological Monitoring Stations
Table 2	Representative Waterbirds
Table 3	Action and Limit Levels and Responses to Evidence of Disturbance to Waterbirds using Ng
	Tung, Sheung Yue and Shek Sheung Rivers during Construction Phase
Table 4	Weather Conditions and Tidal Information of Survey Dates in the Reporting Month
Table 5	Total Bird Species and Abundance at Point Count Locations in the Reporting Month
Table 6	Abundance of Representative Waterbirds at Point Count Locations in the Reporting Month
Table 7	T-test Result for Waterbirds in the Reporting Month
Table 8	Observations during the Ecological Monitoring in the Reporting Month
	LIST OF APPENDICES
Append	ix A Recorded Bird Species and their Abundance in the Reporting Month
Append	ix B Total Waterbird Abundance from Point Count
Append	ix C Abundance of Representative Waterbirds from Point Count
Append	ix D Baseline Survey Data (Winter)
Append	ix E Survey Photos
	LIST OF FIGURES
Figure 1	Transect and Point Count Locations

Transect and Point Count Locations (Zoomed In)



Figure 1a

Monthly Progress Report for May 2024 (Issue 1)

1 INTRODUCTION

- 1.1 According to Section 12.3.2.5 of "Updated EM&A Manual for Advance And First Stage Works of Kwu Tung North and Fanling North New Development Areas", monitor of measures to minimise disturbance to waterbirds on Ng Tung, Sheung Tue and Shek Sheung Rivers is required.
- aec Ltd. has been appointed by Action-United Environmental Services & Consulting (AUES) to conduct weekly transect bird surveys at high and low tides along Ng Tung River, Sheung Yue River and Shek Sheung River; and identify sources of actual and potential disturbances to birds due to construction activities of WSD Contract No. 3/WSD/20 Reclaimed Water Supply to Sheung Shui and Fanling. As instructed by the Contractor, the commencement date of the survey was in the week of 10th January 2022. This monthly report summarises the monitoring findings in May 2024.

2 MONITORING METHODOLOGY

2.1 The survey methodology references the methodology stated in approved Baseline Monitoring Report (Ecology) (Version 1) (prepared by Cinotech Consultants Limited (2019)) under "Contract No. SPW 08/2019 – Shek Wu Hui Effluent Polishing Plant – Main Works Stage 1". Three transects and seven point count locations were selected within the 500m boundary of Ng Tung, Sheung Yue and Shek Sheung River. These locations are shown in **Figure 1** and summarized in **Table 1**.

Table 1 Ecologica	Monitoring	Stations
-------------------	-------------------	-----------------

Monitoring Stations	Descriptions	Influenced by Tidal Action		
Transect T1				
Transect T2				
Point Count Location P1	Along Ng Tung Biyor	No		
Point Count Location P2	Along Ng Tung River	No		
Point Count Location P3				
Point Count Location P4				
Point Count Location P5	At Shek Sheung River	No		
Point Count Location P3	(Low-flow Channel)	NO		
Transect T3	Along Shek Sheung River &	Yes		
Transect 15	Sheung Yue River	163		
Point Count Location P6	At Shek Sheung River	Yes		
Point Count Location P7	At Intersection between Sheung	Yes		
Point Count Location P7	Yue and Shek Sheung River	res		

- 2.2 Surveys were conducted on a weekly basis at both high and low tides (it is considered high tide when tidal levels are above 1.5m and low tide when tidal levels are below 1.5m at Tsim Bei Tsui Station).
- 2.3 All avifauna species that were seen or heard were identified and quantified along transects and at point count locations. Survey data would be recorded continuously by the surveyor as they walked along the transects, while survey data of each point count location would be collected for 5-minutes after surveyor reached the designated point count location. During the surveys, the utilisation of Ng Tung River, Sheung Yue River and Shek Shui River and their immediate environs/habitats by waterbirds would be focused. For comparison and data analysis, the transect routes and point count locations followed Figure 1 of the approved Baseline Monitoring Report (Ecology) (Version 1). Locations of T1, T2, and P1 to P4 were adjusted to the opposite side of Ng Tung River as the original transects were inaccessible due to various construction projects.



Provision of EM&A (Ecological) Monitoring

Job Ref.: 21/2063/582 AUES-SWHTSE

Monthly Progress Report for May 2024 (Issue 1)

- 2.4 Noticeable behaviours such as breeding, nesting, roosting, feeding and presence of recently fledged juveniles were recorded and reported. In the case which such behaviours were observed for species of conservation importance, the Resident Engineer (RE), the Contractor and the Independent Environmental Checker (IEC) would be immediately notified after the survey such that the Contractor could review the current construction programme and minimize disturbances due to construction activities.
- 2.5 Weather conditions, tidal information, time of the survey and other noticeable activities occurring within the vicinity of the survey area were recorded.

3 ANALYTICAL METHODOLOGY

3.1 Total numbers of waterbirds and six representative waterbird species (listed in **Table 2**) are used as an indicator of the level disturbance to waterbirds at each of the survey locations. Species listed as wetland-dependent according to Carey *et al.* (2001) are defined as waterbirds. A significant decline in the abundance of all or representative waterbirds would indicate a high level of disturbance.

Table 2 Representative Waterbirds

Common Name	Species Name	Chinese Name		
Chinese Pond Heron	Ardeola bacchus	池鷺		
Eastern Cattle Egret	Bubulcus coromandus	牛背鷺		
Grey Heron	Ardea cinerea	蒼鷺		
Great Egret	Ardea alba	大白鷺		
Little Egret	Egretta garzetta	小白鷺		
Great Cormorant	Phalacrocorax carbo	普通鸕鷀		

Survey data from each month is compared to the baseline monitoring data. Baseline monitoring data was downloaded and extracted from the Baseline Monitoring Report retrieved from the following hyperlink (the extracted summer dataset of the baseline monitoring data is shown in **Appendix D**): https://www.epd.gov.hk/eia/register/english/permit/fep1792018/documents/blmrev1/pdf/blmrev1. https://www.epd.gov.hk/eia/register/english/permit/fep1792018/documents/blmrev1/pdf/blmrev1. https://www.epd.gov.hk/eia/register/english/permit/fep1792018/documents/blmrev1/pdf/blmrev1. <a href="https://www.epd.gov.hk/eia/register/english/permit/fep1792018/documents/blmrev1/pdf/blmrev1 https://www.epd.gov.hk/eia/register/english/permit/fep1792018/documents/blmrev1/pdf/blmrev1 https://www.epd.gov.hk/eia/register/english/permit/fep1792018/documents/blmrev1/pdf/blmrev1 https://www.epd.gov.hk/eia/register/english/permit/fep1792018/documents/blmrev1/pdf/blmrev1 https://www.epd.gov.hk/eia/register/english/permit/fep1792018/documents/blmrev1/pdf/blmrev1 https://www.epd.gov.hk/eia/register/english/permit/fep1792018/documents/blmrev1 <a href="https://www.epd.gov.hk/eia/register/english/permit/fep1792018/documents/blmrev

3.2 If the collected data for the reporting month shows a significant difference at the 95% confidence level, the action level will be triggered. If the collected data for the reporting month shows a significant difference at the 99% confidence level, the limit level is triggered and corresponding suggestions would be given to minimize the disturbances according to **Table 3**.

Table 3 Action and Limit Levels and Responses to Evidence of Disturbance to Waterbirds using Ng Tung, Sheung Yue and Shek Sheung Rivers during Construction Phase

0, 0 0								
Action Level	Response	Limit Level	Response					
Decline in numbers	Investigate cause(s) and	Decline in numbers of all	Investigate cause(s) and					
of all waterbird species	if cause(s) identified as	waterbird species	if cause(s) identified as					
relative to numbers	related to NDAs project	relative to numbers	related to the NDAs					
during Baseline	instigate remedial action	during Baseline	project instigate					
		Monitoring such that the	remedial action.					



Provision of EM&A (Ecological) Monitoring

Job Ref.: 21/2063/582 AUES-SWHTSE

Monthly Progress Report for May 2024 (Issue 1)

Action Level	Response	Limit Level	Response
Monitoring such that the	to remove or reduce	Limit Level response is	Review and adjust
Action Level response is	source of disturbance.	triggered.	project's Long Valley
triggered.			Nature Park (LVNP)
			management measures
			to improve conditions
			for affected species.
Decline in numbers of	Investigate cause(s) and	Decline in numbers of	Investigate cause(s) and
any one Waterbird	if cause(s) identified as	any one Waterbird	if cause(s) identified as
species occurring in	related to NDAs project	species occurring in	related to the NDAs
significant numbers*	instigate remedial action	significant numbers*	project instigate
during Baseline	to remove or reduce	during Baseline	remedial action.
Monitoring such that the	source of disturbance.	Monitoring such that the	Review and adjust
Action Level response is		Limit Level response is	project's LVNP
triggered.		triggered.	management measures
			to improve conditions
			for affected species.

Note: Whether numbers are significant depend on species and season after collection and evaluation of baseline survey data.

3.3 In order to increase the sample size and reduce the random error on each survey day, survey data would be collectively analysed on a monthly basis. The collective data of each month is also compared to the baseline data of the respective month and season instead of the entire data set, to account for the seasonal variation in the abundance of waterbirds. In this study, the winter season is defined as October to March, while the summer season is defined as April to September.

4 RESULTS

4.1 The weather conditions and tide levels on the survey dates are listed in the table below.

Table 4 Weather Conditions and Tidal Information of Survey Dates in the Reporting Month

High Tide				Low Tide			
Date	Time	Time Tide (m) Weather		Date	Time	Tide (m)	Weather
30-Apr-24	16:00	2.13	Cloudy	03-May-24	12:00	1.38	Windy
09-May-24	14:00	1.86	Windy	08-May-24	15:00	1.04	Cloudy
16-May-24	15:00	2.09	Sunny	17-May-24	11:00	1.48	Sunny
23-May-24	10:00	2.64	Cloudy	22-May-24	14:00	1.12	Rainy
30-May-24	14:00	2.38	Rainy	31-May-24	10:00	1.37	Rainy

4.2 Abundance and diversity of total bird species and key species are summarized in **Tables 5** and **6** respectively. Detailed list of avifauna recorded is provided in **Appendix A**.

Table 5 Total Bird Species and Abundance at Point Count Locations in the Reporting Month

Category	Number of Species Abundance			
All Avifauna	30	381		
Waterbirds	9	137		



Reclaimed Water Supply to Sheung Shui and Fanling – Provision of EM&A (Ecological) Monitoring

Job Ref.: 21/2063/582 AUES-SWHTSE Monthly Progress Report for May 2024 (Issue 1)

Table 6 Abundance of Representative Waterbirds at Point Count Locations in the Reporting Month

Common Name	Species Name	Chinese Name	Abundance
Chinese Pond Heron	Ardeola bacchus	池鷺	26
Eastern Cattle Egret	Bubulcus coromandus	牛背鷺	13
Grey Heron	Ardea cinerea	蒼鷺	0
Great Egret	Great Egret Ardea alba		12
Little Egret	Little Egret Egretta garzetta		55
Great Cormorant Phalacrocorax carbo		普通鸕鷀	0

5 ANALYSIS

The results of Student's t-test for all waterbirds and representative waterbirds are compiled in **Table**7 respectively. Further details are provided in **Appendices B** and **C**.

Table 7 T-test Result for Waterbirds in the Reporting Month

Table 7 1-test Result for Waterbirds in the Reporting Month										
		Monthly				Seasonal				
Category	T-value	df	р	Action Level	Limit Level	T-value	df	р	Action Level	Limit Level
All Waterbirds	-2.014	7	0.042	*		-2.899	5	0.017	*	
Chinese Pond Heron	-4.387	12	0.000	*	*	-6.914	8	0.000	*	*
Eastern Cattle Egret			No decline	<u>;</u>				No decline	;	
Grey Heron	N		No decline		-1.866	37	0.035	*		
Great Egret		No decline				-0.191	5	0.428		
Little Egret	-4.235	12	0.001	*	*	-6.317	8	0.000	*	*
Great Cormorant		No decline						No decline	9	

^{* =} level triggered

- In this reporting month, decline in waterbird have triggered the action levels when compared to the monthly and seasonal data, while Chinese Pond Herons and Little Egrets have triggered the limit levels when compared to the monthly and seasonal data, and decline in Grey Herons has also triggered the action level when compared to the seasonal data. Nonetheless, considerable abundances of Chinese Pond Heron (101), Grey Heron (8) and Little Egret (30) were recorded in flight or foraging in the channel from transect surveys in the reporting month.
- 5.3 As discussed in previous reports, the decline of individual waterbird species should not be the result of increased disturbances from the Project or surrounding on-going projects, as increased disturbance would discourage multiple waterbird species from foraging near the transects and point count locations instead. Thus, it is suggested that construction of the current project did not directly cause the decline in these two bird species.
- 5.4 Nevertheless, other construction and anthropogenic activities around the survey transects have still been active during the reporting month and the following activities were noted.
- 5.5 A playback device for bird calls was seen to be installed by AECOM near the pond in T1 since the survey on 3rd April 2023, however the playback device was not switched on during the surveys in the reporting month. Egret dummies were observed being tied on the trees of the same pond since the survey on 17th October 2023, which are assumed to attract roosting ardeids. This may potentially lower the number of waterbirds and representative waterbirds visiting P1 and P2 as the birds might be incentivized to forage and roost in the pond but away from these two point count locations.



WSD Contract No. 3/WSD/20

Reclaimed Water Supply to Sheung Shui and Fanling -

Provision of EM&A (Ecological) Monitoring

Job Ref.: 21/2063/582 AUES-SWHTSE

Monthly Progress Report for May 2024 (Issue 1)

- Road enhancement and sewerage system upgrade works by DSD along T2 near P3 were active throughout the surveying month, this construction was extended to P4 since the survey on 17th April 2024, where excavators were in use (Photo 2 of **Appendix E**). The use of crane trucks were also observed on the pavement next to P3 since the survey on 23rd May 2024 (Photo 3 of **Appendix E**), and hence the disturbance level at P3 is expected to increase.
- 5.7 An extension of the sewerage system upgrade works (Section 5.6) has been in operation at the Eastern bank of Shek Sheung River near P5, since the survey on 23rd August 2023. Machinery and stockpiles have been present within its construction area, which may be a potential source of disturbance that discourages birds from foraging near P5.
- 5.8 The construction by Civil Engineering and Development Department (CEDD) near P7 was observed active throughout the entire reporting month. A pit was observed to be constructed during the survey on 5th April 2023. Piling works of the same construction was also observed at T3, roughly midway between P6 and P7, and since the survey on 11th September 2023, excavators have been used on the opposite bank to the survey transect as well. Concrete blocks with metal bars attached have been placed in the river next to the piling site since the survey on 29th November 2023.
- An unknown construction works owned by Build King Richwell Engineering Joint Venture (BKREJV) was observed to have started since the survey on 9th January 2024. The construction was located in a cleared area between Sheung Yue River and the Sheung Shui Slaughterhouse, and involved excavation and drilling works. During the survey on 31st May 2024, the excavated pit was seen to be filled halfway (Photo 4 of **Appendix E**).
- 5.10 Monitoring work will be continued next month to evaluate any construction impact on waterbirds. The construction site should continue keeping the best site practice in noise control to minimize disturbance caused to waterbirds. No further action is advised at the moment.

6 OBSERVATIONS

- 6.1 The types of Waterbird behavior observed during ecological monitoring are listed below:
 - Flying
 - Resting
 - Foraging
- 6.2 The anthropogenic activities observed during ecological monitoring are listed in **Table 8.**



WSD Contract No. 3/WSD/20

Reclaimed Water Supply to Sheung Shui and Fanling -

Provision of EM&A (Ecological) Monitoring

Job Ref.: 21/2063/582 AUES-SWHTSE Monthly Progress Report for May 2024 (Issue 1)

Table 8 Observations of the anthropogenic activities during the Ecological Monitoring in the Reporting Month

Location	Observations					
Location	Project Related	Non-project Related				
T1 (PC1, PC2)	/	Fishing, placement of egret dummies at nearby pond (AECOM)				
T2 (PC3, PC4)	Excavators observed in Project Site	Sewerage system upgrade and road enhancement (DSD)				
PC5	/	Placement of construction materials on riverbank (part of the sewerage system upgrade by DSD)				
T3 (PC6, PC7)	/	Fishing, piling works at P7 and along T3 (CEDD), excavation and drilling works (BKREJV), planting in cylindrical tubes and laying of concrete blocks				

7 REFERENCES

Carey, G.J., Chalmers, M.L., Diskin, D.A., Kennerley, P.R., Leader, P.J., Leven, M.R., Lewthwaite, R.W., Melville, D.S., Turnbull, M., and Young, L. 2001. The Avifauna of Hong Kong. Hong Kong Bird Watching Society, Hong Kong.

Cinotech Consultants Limited. 2019. Contract No. SPW 08/2019 Shek Wu Hui Effluent Polishing Plant – Main Works Stage 1 Baseline Monitoring Report (Ecology) (Version 1). Accessed from https://shekwuhui.cinotech.hk/?page id=24 in Jan 2022.



Provision of EM&A (Ecological) Monitoring

Job Ref.: 21/2063/582 AUES-SWHTSE Monthly Progress Report for May 2024 (Issue 1)

Appendix A Recorded Bird Species and their Abundance in the Reporting Month

Common Name	Chinese Name	Scientific Name	Waterbird	Point Count Abundance	Transect Abundance	
Black-crowned Night Heron	夜鷺	Nycticorax nycticorax	Y	1	++	
Chinese Pond Heron	池鷺	Ardeola bacchus	Y	26	+++++	
Eastern Cattle Egret	牛背鷺	Bubulcus coromandus	Υ	13	+++	
Grey Heron	蒼鷺	Ardea cinerea	Υ		+	
Great Egret	大白鷺	Ardea alba	Υ	12	+++	
Little Egret	小白鷺	Egretta garzetta	Y	55	+++++	
Great Cormorant	普通鸕鷀	Phalacrocorax carbo	Y		+	
Black Kite	黑鳶	Milvus migrans	N	2	+	
White-breasted Waterhen	白胸苦惡鳥	Amaurornis phoenicurus	Y	1	+	
common moorhen	黑水雞	Gallinula chloropus	Y		+	
Common Sandpiper	機鷸	Actitis hypoleucos	Y	4		
Common Greenshank	青腳鷸	Tringa nebularia	Υ	24	+	
Spotted Dove	珠頸斑鳩	Spilopelia chinensis	N	18	+++++	
Greater Coucal	褐翅鴉鵑	Centropus sinensis	N		+	
Asian Koel	噪鵑	Eudynamys scolopaceus	N	9	+++	
Large Hawk-cuckoo	大鷹鵑	Hierococcyx sparverioides	N	1	++	
House swift	小白腰雨燕	Apus nipalensis	N		+	
Pied Kingfisher	斑魚狗	Ceryle rudis	Υ		+	
Alexandrine Parakeet	亞歷山大鸚鵡	Psittacula eupatria	N	3	++	
Black Drongo	黑卷尾	Dicrurus macrocercus	N		+	
Red-billed Blue Magpie	紅嘴藍鵲	Urocissa erythroryncha	N		+	
Oriental Magpie	喜鵲	Pica serica	N	1	++	
Collared Crow	白頸鴉	Corvus torquatus	Υ	1		
Japanese Tit	日本山雀	Parus minor	N	1	+++	
Red-whiskered Bulbul	紅耳鵯	Pycnonotus jocosus	N	9	++	
Chinese Bulbul	白頭鵯	Pycnonotus sinensis	N	2	++	
Barn Swallow	家燕	Hirundo rustica	N	11	+++	
Yellow-browed Warbler	黃眉柳鶯	Phylloscopus inornatus	N		+	
Dusky Warbler	褐柳鶯	Phylloscopus fuscatus	N		+	
Yellow-bellied Prinia	黃腹鷦鶯	Prinia flaviventris	N	2	+	
Common Tailorbird	長尾縫葉鶯	Orthotomus sutorius	N	1	+	
Masked Laughingthrush	黑臉噪鶥	Pterorhinus perspicillatus	N	4	++	
Swinhoe's white-eye	暗綠繡眼鳥	Zosterops simplex	N	3	+	
Crested Myna	八哥	Acridotheres cristatellus	N	134	+++++	
Common Myna	家八哥	Acridotheres tristis N 1		1		
Black-collared Starling	黑領椋鳥	Gracupica nigricollis	Gracupica nigricollis N 26		+++++	
Oriental Magpie Robin	鵲鴝	Copsychus saularis	Copsychus saularis N 3		+	
House Sparrow	家麻雀	Passer domesticus N 3		3	+	
Eurasian Tree Sparrow	樹麻雀	Passer montanus N		6	+	
White Wagtail	白鶺鴒	Motacilla alba	N	4	++	
	•	Total Point Count Abundance		381		

WSD Contract No. 3/WSD/20

Reclaimed Water Supply to Sheung Shui and Fanling -

Provision of EM&A (Ecological) Monitoring

Job Ref.: 21/2063/582 AUES-SWHTSE

Monthly Progress Report for May 2024 (Issue 1)

Common Name	Chinese Name	Scientific Name	Waterbird	Point Count Abundance	Transect Abundance
		Total Waterbirds		137	

For transect abundance, +: 1-10, ++: 11-20, +++: 21-30, ++++: 31-40, +++++: >40



Provision of EM&A (Ecological) Monitoring

Job Ref.: 21/2063/582 AUES-SWHTSE Monthly Progress Report for May 2024 (Issue 1)

Appendix B Total Waterbird Abundance from Point Count

	Survey Infor	mation		Number of Waterbirds				
Week	Date	Time	Tide Level	Individuals Recorded	Total			
1	30-Apr-24	16:00	High	13	45			
1 1	03-May-24	12:00	Low	32	45			
2	08-May-24	15:00	Low	11	25			
2	09-May-24	14:00	High	14	25			
3	16-May-24	15:00	High	4	10			
3	17-May-24	11:00	Low	6	10			
4	22-May-24	14:00	Low	21	34			
4	23-May-24	10:00	High	13	34			
_	30-May-24	14:00	High	7	22			
5	31-May-24	10:00	Low	16	23			
	Sur		vey Average	27.4				
			Dasalina	May Average	41.44			
		Baseline	Summer Average	45.34				

WSD Contract No. 3/WSD/20

Reclaimed Water Supply to Sheung Shui and Fanling -

Provision of EM&A (Ecological) Monitoring

Job Ref.: 21/2063/582 AUES-SWHTSE Monthly Progress Report for May 2024 (Issue 1)

Appendix C Abundance of Representative Waterbirds from Point Count

Representative Species		Recorded Abundance (May 2024)						Baseline	
Common Name	Species Name	Week 1	Week 2	Week 3	Week 4	Week 5	Average	May Average	Summer Average
Chinese Pond Heron	Ardeola bacchus	6	6	1	9	4	5.2	15	16.18
Eastern Cattle Egret	Bubulcus coromandus	5	1	0	5	2	2.6	2.33	3.32
Grey Heron	Ardea cinerea	0	0	0	0	0	0	0	0.55
Great Egret	Ardea alba	3	0	0	5	4	2.4	1.67	2.61
Little Egret	Egretta garzetta	7	13	9	13	13	11	20	20.53
Great Cormorant	Phalacrocorax carbo	0	0	0	0	0	0	0	0



Provision of EM&A (Ecological) Monitoring

Job Ref.: 21/2063/582 AUES-SWHTSE Monthly Progress Report for May 2024 (Issue 1)

Appendix D Baseline Survey Data (Summer)

* Only include data from "All Waterbirds" and the six representative waterbird species for data analysis

Representat	Recorded Abundance (Summer Baseline)								
Common Name Species Name		06-04-18	13-04-18	19-04-18	27-04-18	04-05-18	11-05-18	17-05-18	25-05-18
All Waterbirds	openes name	37	71	78	52	59	47	48	50
Chinese Pond Heron	Ardeola bacchus	9	27	21	10	17	16	14	19
Eastern Cattle Egret	Bubulcus coromandus	5	9	24	15	13	0	2	1
Grey Heron	Ardea cinerea	0	0	0	0	0	0	0	0
Great Egret	Ardea alba	2	6	2	5	6	5	1	2
Little Egret	Egretta garzetta	16	24	30	22	18	18	29	28
Great Cormorant	Phalacrocorax carbo	0	0	0	0	0	0	0	0
Representat		-		Recorded	Abundanc	e (Summei	r Baseline)		
Common Name	Species Name	01-06-18	04-06-18	15-06-18	20-06-18	26-06-18	01-07-18	13-07-18	16-07-18
All Waterbirds		68	63	55	51	50	59	40	43
Chinese Pond Heron	Ardeola bacchus	26	25	23	18	20	24	13	18
Eastern Cattle Egret	Bubulcus coromandus	8	8	5	5	3	2	2	3
Grey Heron	Ardea cinerea	0	0	0	0	0	0	0	0
Great Egret	Ardea alba	3	4	2	5	4	3	2	2
Little Egret	Egretta garzetta	29	26	25	23	21	29	23	20
Great Cormorant	Phalacrocorax carbo	0	0	0	0	0	0	0	0
Representative Species		Recorded Abundance (Summer Baseline)							
Common Name	Species Name	27-07-18	10-08-18	13-08-18	24-08-18	27-08-18	07-09-18	10-09-18	21-09-18
All Waterbirds		47	39	41	33	35	25	48	54
Chinese Pond Heron	Ardeola bacchus	17	14	19	10	14	6	16	13
Eastern Cattle Egret	Bubulcus coromandus	0	0	1	1	0	0	0	1
Grey Heron	Ardea cinerea	0	0	0	0	0	3	3	9
Great Egret	Ardea alba	3	2	3	0	3	3	6	4
Little Egret	Egretta garzetta	27	21	18	18	15	9	21	18
Great Cormorant	Phalacrocorax carbo	0	0	0	0	0	0	0	0
Representat	tive Species	Recorded Abundance (Summer Baseline)							
Common Name	Species Name	26-09-18	04-04-19	10-04-19	18-04-10	22-04-19	03-05-19	08-05-19	17-05-19
All Waterbirds		48	30	30	48	39	34	28	23
Chinese Pond Heron	Ardeola bacchus	19	11	12	11	13	16	10	4
Eastern Cattle Egret	Bubulcus coromandus	0	3	0	0	3	3	0	0
Grey Heron	Ardea cinerea	6	0	0	0	0	0	0	0
Great Egret	Ardea alba	7	1	2	2	0	0	1	0
Little Egret	Egretta garzetta	14	14	15	25	23	14	16	18
Great Cormorant	Phalacrocorax carbo	0	0	0	0	0	0	0	0
Representat	tive Species			Recorded	Abundanc	e (Summei	r Baseline)		
Common Name	Species Name	20-05-19	31-05-19	05-06-19	14-06-19	18-06-19			
All Waterbirds		45	39	33	40	57			
Chinese Pond Heron	Ardeola bacchus	23	16	15	18	23			
Eastern Cattle Egret	Bubulcus coromandus	2	0	0	0	7			
Grey Heron	Ardea cinerea	0	0	0	0	0			
Great Egret	Ardea alba	0	0	2	3	2			
Little Egret	Egretta garzetta	19	20	16	17	22			
Great Cormorant	Phalacrocorax carbo	0	0	0	0	0			



Appendix E Survey Photos

Photo 1 Excavators observed at project site at P4 (16/5/2024)



Photo 3 Extension of road construction at T2 near P3 (23/5/2024)

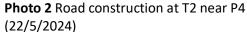




Photo 4 Drilling machine and excavator at BKREJV construction site at T3 (31/5/2024)



Photo 5 Remote boating at P2 (9/5/2024)



Photo 6 Great Cormorant at T3 (3/5/2024)





Figure 1 Transect and Point Count Location



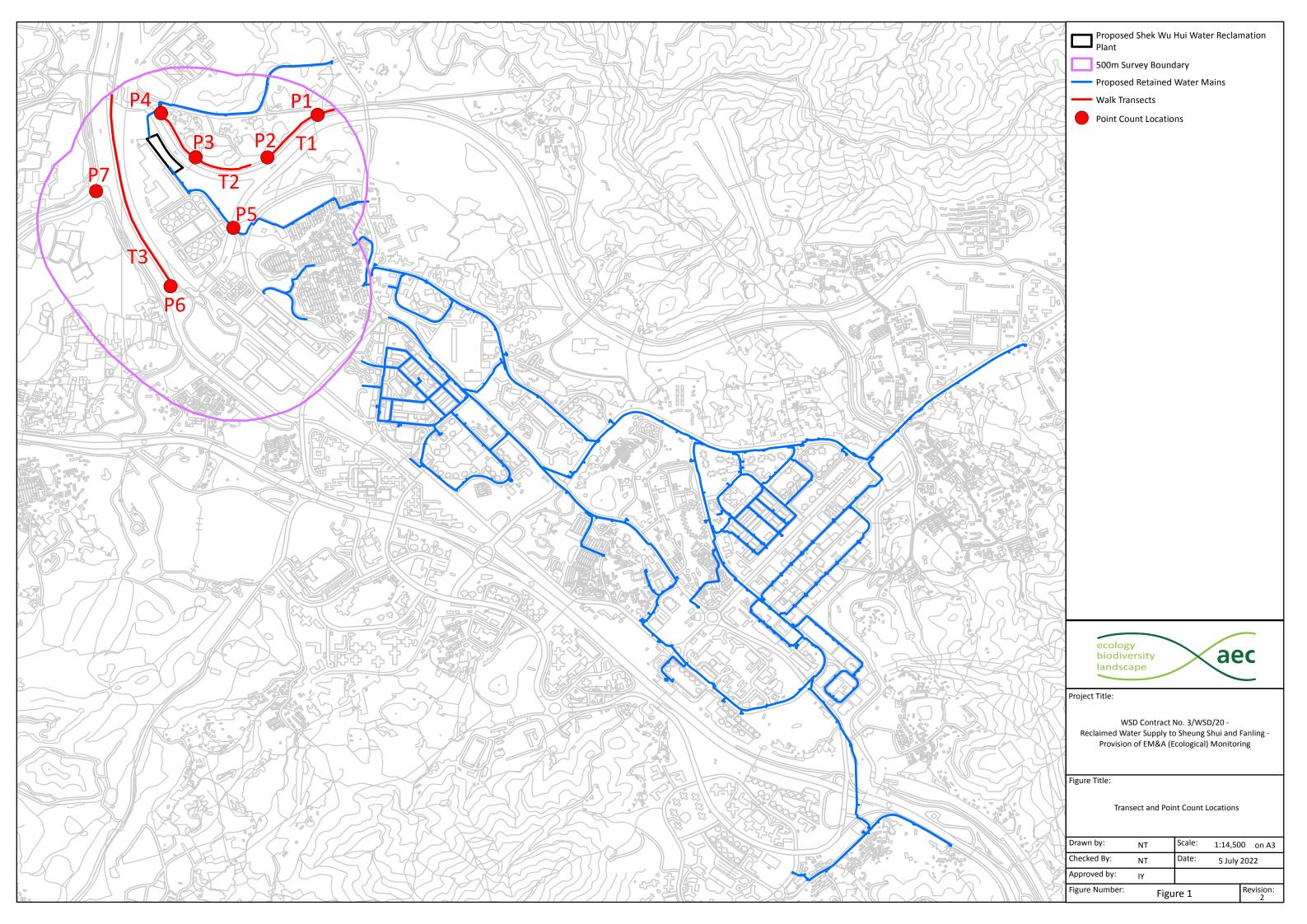


Figure 1a Transect and Point Count Location (Zoomed In)



